American University of Beirut

The Farm: An Advancement Back to Nature

Maria El Khatib

Department of Architecture and Design May 17, 2020 BArch Degree

### AMERICAN UNIVERSITY OF BEIRUT

### THESIS, DISSERTATION, PROJECT RELEASE FORM

Student Name: El Khatib	Maria	Hazem	
Last	First	Middle	
<ul><li>ArDT Project (Architecture D</li><li>GDRP Project (Graphic Designation)</li></ul>	•		
I authorize the American U my project; (b) include such copie make freely available such copie	ies in the archives and		versity; and (c)
I authorize the American Umy project; (b) include such copie make freely available such copie after:  One year from the date the copie of the copie	ies in the archives and s to third parties for re ate of submission of nate of submission of r	esearch or educational purpos ny thesis. my thesis.	versity; and (c)
MARIA	May 17, 2020		
Signature	Date		

This form is signed when submitting the thesis, dissertation, or project to the University Libraries.

### AMERICAN UNIVERSITY OF BEIRUT

UNDERGRADUATE DESIGN THESIS
IN
ARCHITECTURE

MRO7 JATTIMBUS

[THE FARM: AN ADVANCEMENT BACK TO NATURE]

[MARIA EL KHATIB]

FALL/SPRING 2019-2020 FALL/SPRING 2019-2020

[NIGGUMAJA ANAH] : ROZIVGA

Approved by Thesis Advisor:

[Signature]

[Full Name, rank]

[Department] (as listed in AUB Catalogue of current year)

Date of Thesis final presentation: [May 17, 2020]

# Table of Content

## Thesis 1

- 1. Back to nature
- 2. The Site
- 3. The Systems

## Thesis 2

- 1. Thesis 1 kickoff
- 2. The urban context
- 3. Program and zoning
- 4. Bcharre: typological and morphological inspiration
- 5. Circulation and user cycle
- 6. Sustainable strategies
- 7. Materiality
- 8. Landscape treatment: vegetation zones1.

Table of contents

Part 1: Back to nature

Part 2: The Site

Part 3: The Systems



The isolation of people from nature and its consequences has been a disaster to the human race. Arguably, this isolation happened at the dawn of the industrial revolution. While industrial society opened the doors to mass production, infrastructure, and technological advancements, the doors that connected the human spirit to nature and the simplicities of life were inevitably shut. The repercussions have not gone by unnoticed.

system that has destabilized, and disregarded, traditional "primitive" societies, while leading the average human into a mind-space and heart-space of unfullfillment, psychological instability, and detachment from the inner self and natural human senses. The physical world has also paid a price. Environmental degradation and the destruction of wild nature are clear exemplifications that we the human race, somewhere and somehow, have gone wrong.

The "advancement" of modern society has led to an industrial-technological

Advancements in infrastructure and technology have made it easy for the economic and technological society to overshadow rural agricultural societies. Consequently, this has left insufficient public attention on rural communities where the human is still able to lead simple lifestyles, living closely with nature.

This dissertation raises a question on the potential of architectural interference. If the development of agricultural societies 20,000 years ago was the starting point of human settlement, therefore the development of architecture was only ever made possible due to agriculture. Unfortunately though, agricultural societies are not given the praise and justice they deserve. So what does the architectural discourse think of this? This thesis poses two main questions. Firstly, considering the irony of the statement, is it possible for an architectural and technological innovation to stand for advanced sustainability yet achieve the simplicity of the primitive past? Secondly, how can one practice architecture not only sustainably, but also mindfully, in the revival of rural communities?

-Jim Carrey

"Society is collapsing and people are starting to recognize that the reason they feel like they're mentally ill is that they are living in a system that is not designed to suit the human spirit."

Part one

Since the beginning of time, the Homo Sapien has evolved to live in wilderness. Our minds and bodies have evolved under the guidelines that nature set for survival. With time, the human grew powerful and was able to "outsmart" the laws of nature through advancements that have led us to believe that we no longer need the river, the rock, the

is that the detachment from nature continues to impact us in the

one place where the fate of humanity lies: our minds.

tree, or the goat to get by our daily lives. What we did not notice, however,





















and enrich the human sensual experience.
An architecture that is sensible to nature is one that will allow and strengthen this experience of the human senses.

Rewilding: the Art of Returning to Nature)

"I spend a lot of my time working with folk who simply don't notice

in a way that seems natural and instinctive to me." (Nick Baker,

things, cannot work their ears or drive their eyes, in fact, use their senses

Of the many fantasies of natural wilderness is the ways through which simple interactions between the human and the Earth may activate



Sensual engagement




Interacting with nature



Interacting with nature




Sensual engagement



Interacting with nature



Sensual engagement



Sensual engagement



Interacting with nature



Interacting with nature

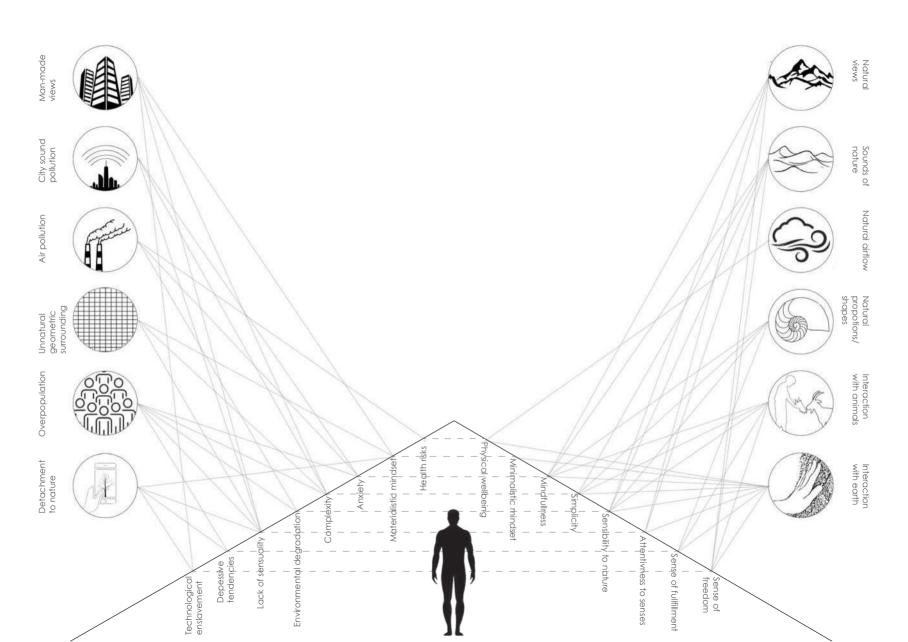
of construction. She or he grows the skill required in order to design and construct in our expanding society. The architect knows that there is a direct relationship between the well being of the human and her or his physical surrounding. And so where does this leave the architect who believes that excessive construction, consumption, and consumerism

coincidence.

Almost anyone today will agree that we live in a deeply troubled society, and considering how far off we have drifted from the natural environment where our minds and bodies have evolved to live, this realization is no

Throughout the architectural discourse, the architect is taught the rules

are the cause to the troubles of our society. Perhaps the architect can use her or his skill and knowledge in innovation to defy the odds and propose a progression that allows for regression.









Megaphones: Sensual enhancements



Free Spirit Spheres, Canada



Stf Kolarbyn Eco Lodge, Sweden

Earthship Patagonia, Argentina

which the human is affected by his or her natural surrounding. The intersection between those factors and the levels through which our minds are impacted by nature (listed on the left of the diagram below),

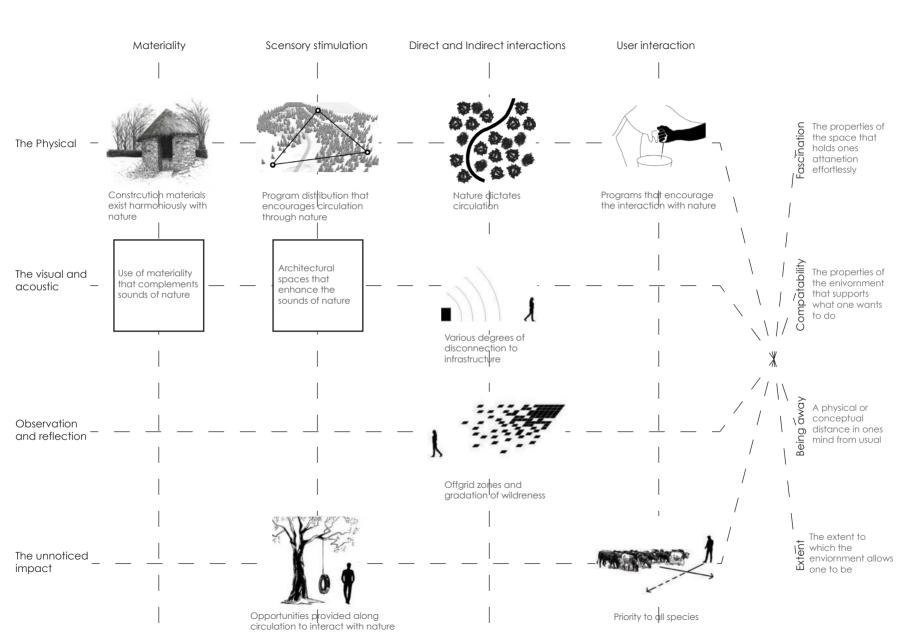
project.

allows for the speculation of certain architectural and programmatic

Research on healing gardens concludes that there are certain factors (listed on the right of the below diagram) that dictate the extents to

gestures that enhance the humans experience in nature. Those guide-

lines will inform future decisions that will be taken in the realization of this

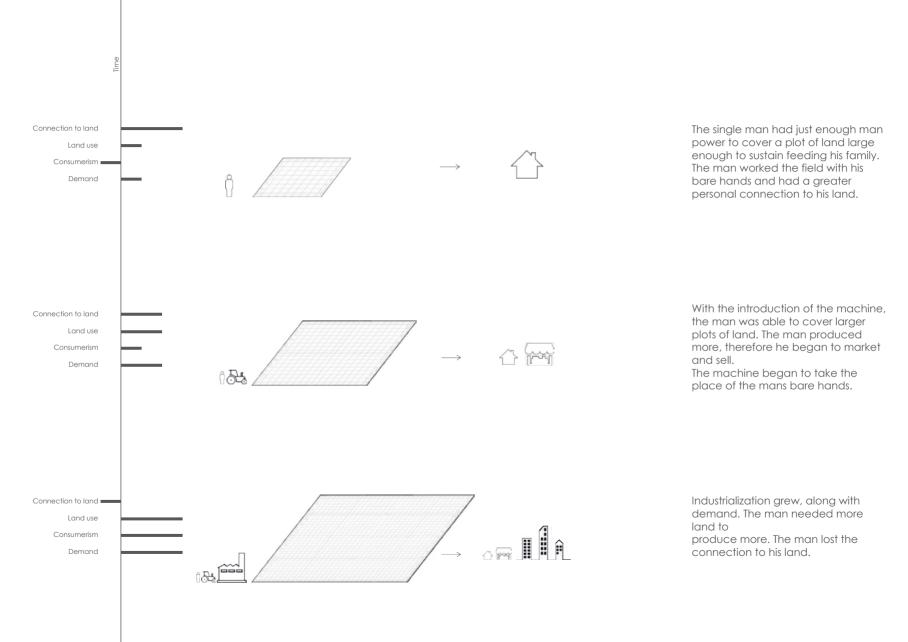


As a result, humans lost the personal connection to their land, and lent it over to the machine. Insensitivity to nature was simply a by-product of human greed.

With the rise of the industrial revolution, the machine has allowed man to

surpass his natural capabilities. Excessive exploitation of land mass

happened in parallell with over population.





Rather than paying attention to the need to bring the human back to nature, technological innovations in farming have focused on methods that widen the gap between the human and the land from which her or his life is made possible.



The intenton of this project will be to draw from the simplicity and

advancements in sustainable agriculture, while learning from the wrong doings of modern industrial farming, to arrive at a decentralized rural farm. The farm will be a tool to enable to livelihoods of local farmers while presenting the platform for individuals to emmerse themselves in

sensitivity of traditional farming methods, as well as from the

nature.



Case 1: Vejlskovgaard Stable / LUMO Architects

Case 2: Goldsmith Architects / Floating Dairy Farm

Case 3: Natuurderij Keizersrande / DAAD Architects

A productive floating farm system to bring food closer to cities.

A replicable and scalable modular

design that can be done on a worldwide scale at different locations.

Combines different market available technologies into a simbiotic single productive platform.

### Case study 1: Sustainable farming Floating farms











#### Rainwater collection

- 1 Food wall irrigation
- 2 Water filtering
- 3 Driking water (cows)
- 4 Clean water for aquaponics (vegetable and fish)


#### Urine/Feces collection

- 5 Artificial grass/Substrate urine collection
- 6 Feces collection by robot

#### **Energy production**

- 7 Biodigestor (biogas and fertilizers)
- 8 Power plant (Heat and electricity)
- 9 Photovoltaic panels
- 10 LED lighting (grass production)

### Similar example: Floating aquaponic farm




Laver 4: Roof structure



Layer 3: Cow stable



Layer 2: Rainwater collection and manure processing



Layer 1: Base structure



Layer 1: Aquaculture - Fish and other species



Layer 2: Hydroponics -Crop production



Layer 3: Solar energy plant

An open structure on the green field with as much outsight as well as insight for the cows, staff, and visitors.

Enhances and respects the quality of the surrounding nature through shape

Connects to different and important surrounding spaces and qualities.

and structure.

Architectural intent is focused on animal welfare, quality and openness rather than signaling the industry.

## Case study 2: Animal sensitive farming Dairy farm





A balcony and path in the grounds around the building givies opportunities to educate and communicate the agriculture industry to visitors.



The free stall barn promotes ethical attitude to the animals as they are the focal point of the entire production.



The architecture is characterized by the dormer profiles where roof and facade flow together and are of the same material.





Openings for views and ventilation



#### Program and functions:

- 1. Entrance to service building
- 2. Office
- 3. Milk shop
- 4. Milk processing
- 5. Feed preperation area
- 6. Slatted floor aboce slurry channel
- 7. Cubicle
- 8. Milking station
- 9. Grooming area
- 10. Calving area
- 11. Mother-calf cubicles
- 12. Calf boxes
- 13. Storage
- 14. Reserves

management are interconnected.

The use of sustainable and local

material and construction and

temporary facades.

natural landscape.

Sustainable farming, estate development, and environmental and water

Exhibits sensibility to the surrounding

## Case study 2: Sustainable farming Dairy farm





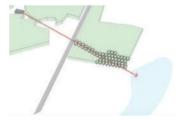
The estate is located where the lower and higher floodplains meet. The spatial configuration ensures that water floods towards the floodplains.



The farm is designed to provide space for education.



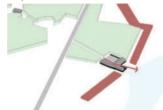
Felled oak trees are used for construction. Slats and stacked straw bales are used as façade covering. Through these temporary facades, useful internal spaces can be constructed.



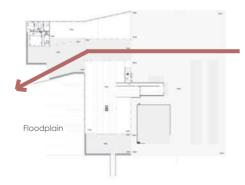
Oak trees to be felled for construction to maintain sight line from old KeizersRande estate



Ground composed of three terraces at different heights, ensuring flow into the floodplains at all water levels.



Final design with new avenue and continious water path to flood plain



-Unknown

"Within nature lies the cure for humanity"

Part two

source of income to many households based in the rural regions of the country. At a larger scale, these agricultural businesses, due to the strong inter-sector linkages, remain to be important in the countries national economy. Agribusinesses, whether small scale or large scale, make a steady contribution to national output, as well as provides employment opportunities to many individuals. In addition to playing a vital role in the

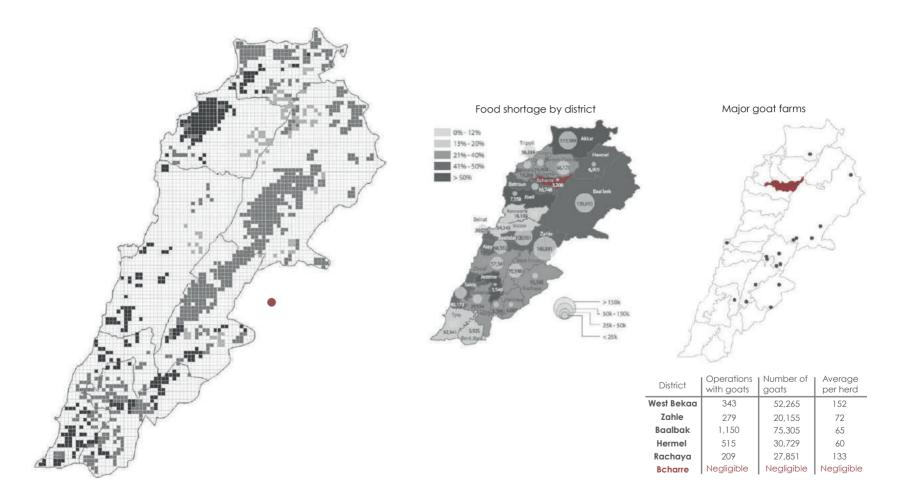
country's national resource management, agriculture contributes signifi-

It goes without mention that Lebanon's agricultural sector is the main

cantly to Lebanon's status on sustainable development.

The unfortunate matter of fact is that the agricultural sector contribution to Lebanon's GDP is dropping annually at a rate of 3.9%. This decline in percentage is associated with certain socio-economical as well as spatial challenges that farmers face. Consequently, It is estimated that over 40% of households working in agriculture in Lebanon are poor, and that workers in agriculture are the poorest amongst all workers.

Promoting sustainable agriculture and rural development in North Lebanon, where agricultural is not as successfull as in the remainder of the country, will be a major intent of this project.



## Domestic goats in Lebanon

Chami

Average milk production 3 kg - 4 kg/day

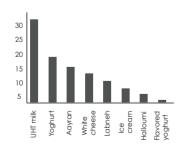
Average Lifespan 16 yrs

Lebanese Baladi Goat

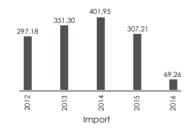
92% Average milk production 1/2 kg - 1 kg/day

Average Lifespan 12 yrs





## Milk product import vs. export (Million \$)





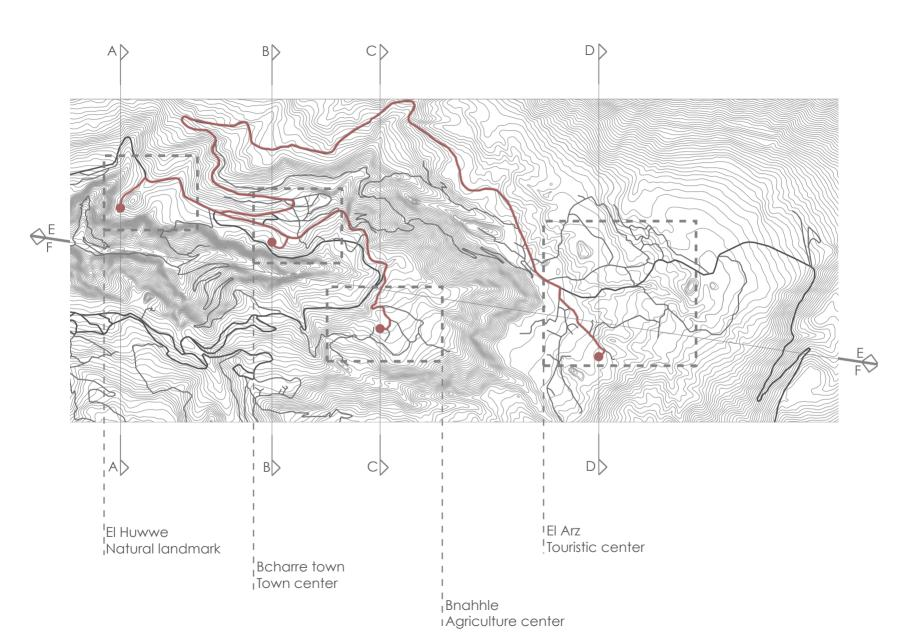
1) Enhance the businesses of small and large scale farmers in the area2) Engage agri/eco-tourism in the rural development of Bcharre3) Promote sustainable farming methods through an effecient

network of production and distribution.

The four chosen site locations were decided upon based on the thematic qualities of the areas, all within the Bcharre district.


An interplay between an agricultural area, a touristic area, a town

market center, and a baren natural attraction will allow for a set of farms that work together to create a network. This network exists in order to:

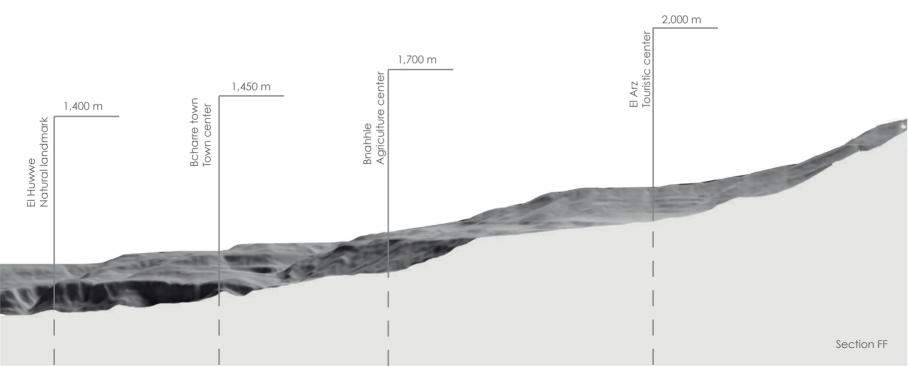


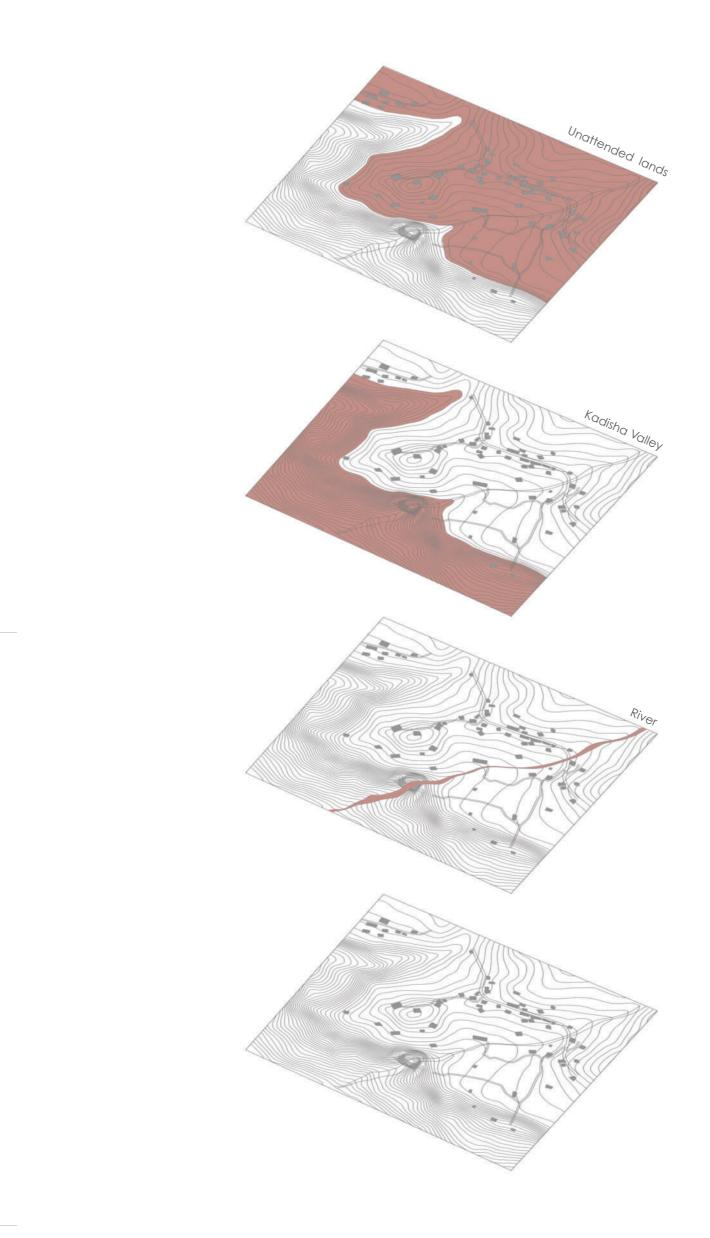
the four sites, each has a distinct landscape and topographical character that allow for different possibilities in agricultural as well as programatic functions.


Although there is only a maximum of 7 kilometers in the distance between

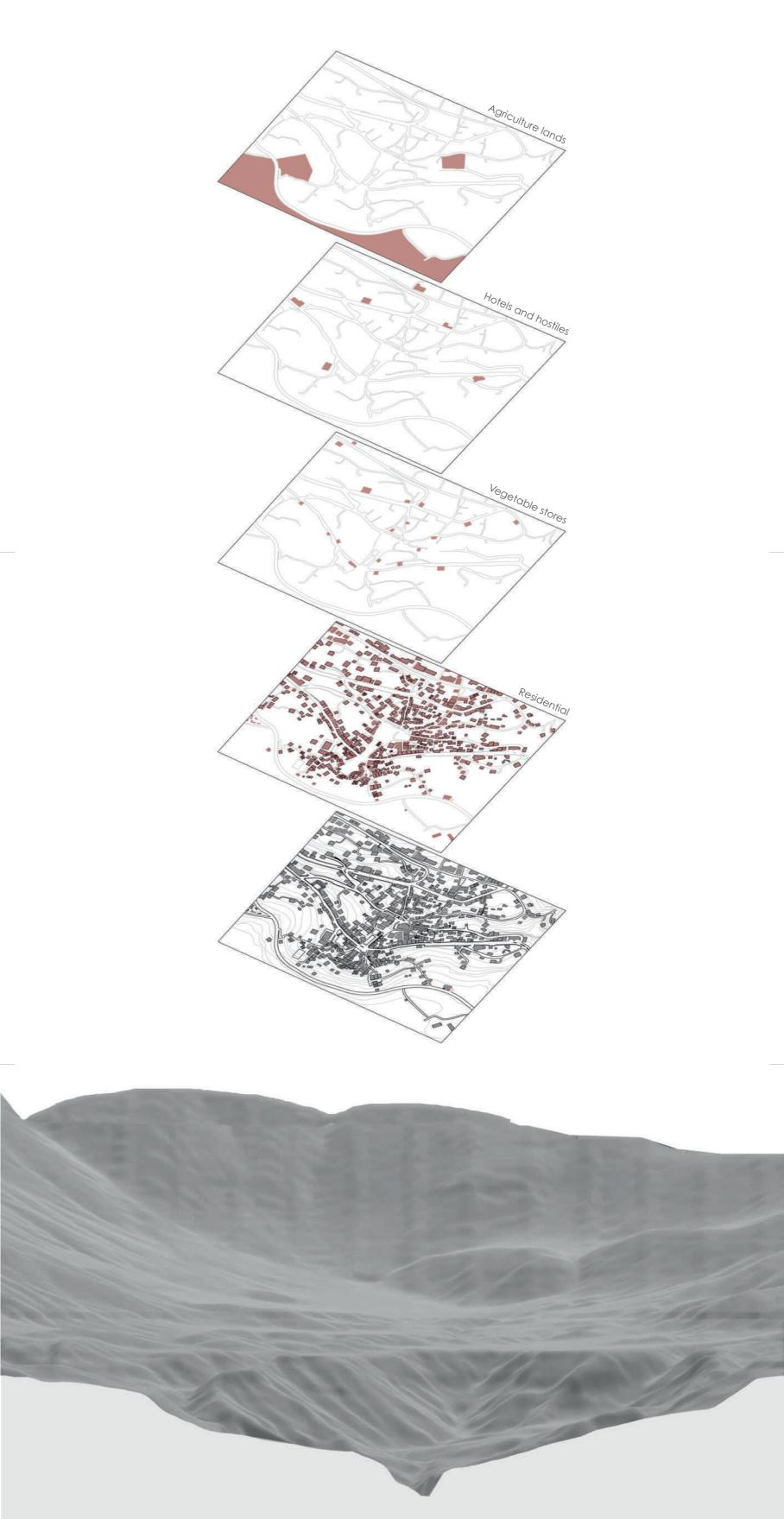


x min	Car					
x min	Foot					
		EI Arz Touristic center uiw uiv	Bnahhle Agriculture center	Bcharre town Town center	EI Huwwe Natural landmark	
		1 hr 15 min				
				5 min 30 min		
				30 Mill	7 min 45 min	-
		10 min				
		1 hr 10 min				
				12 min 1 hr 15 min		_
		15 min				
		1 hr 40 min				
Section EE						

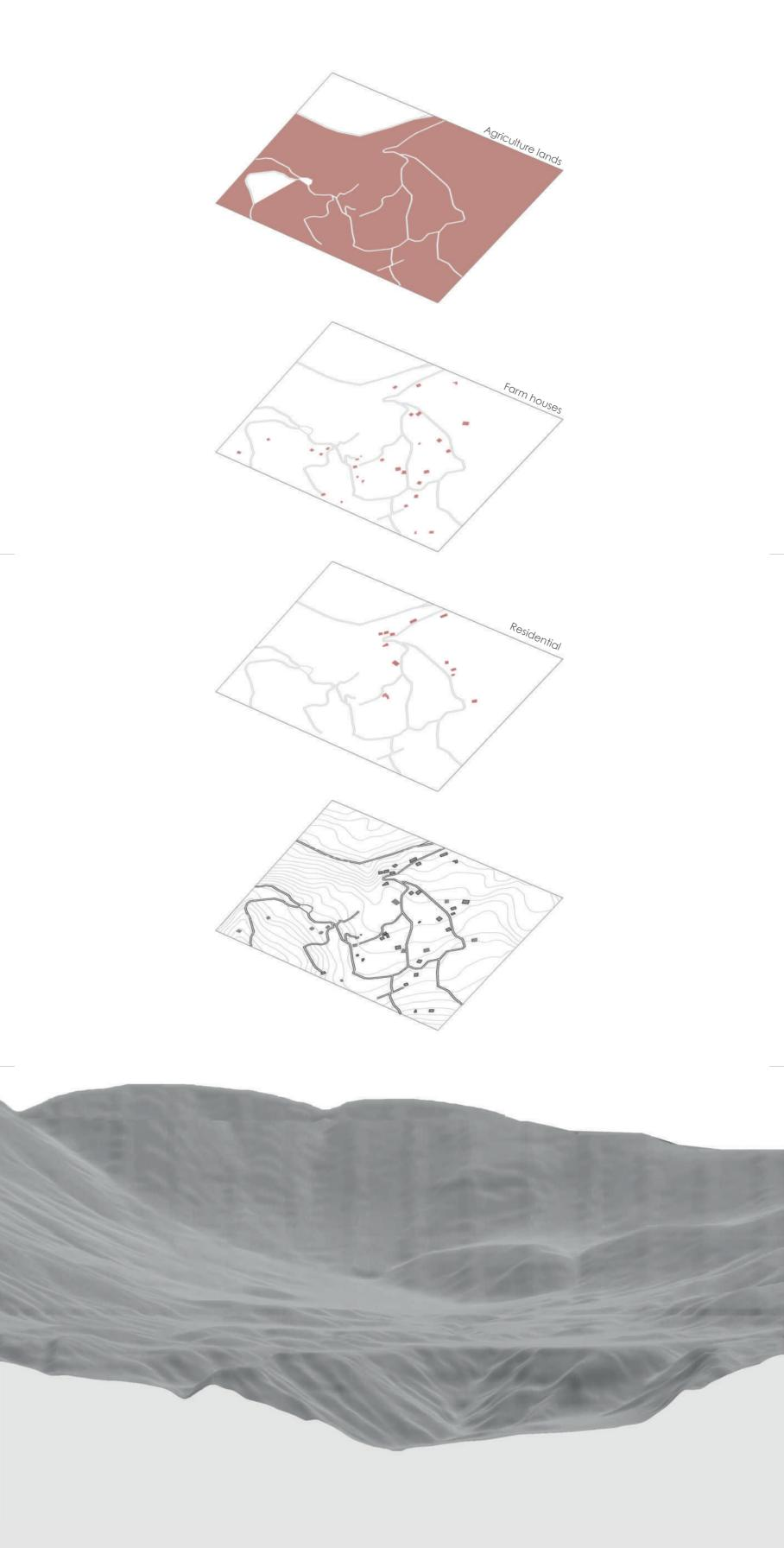


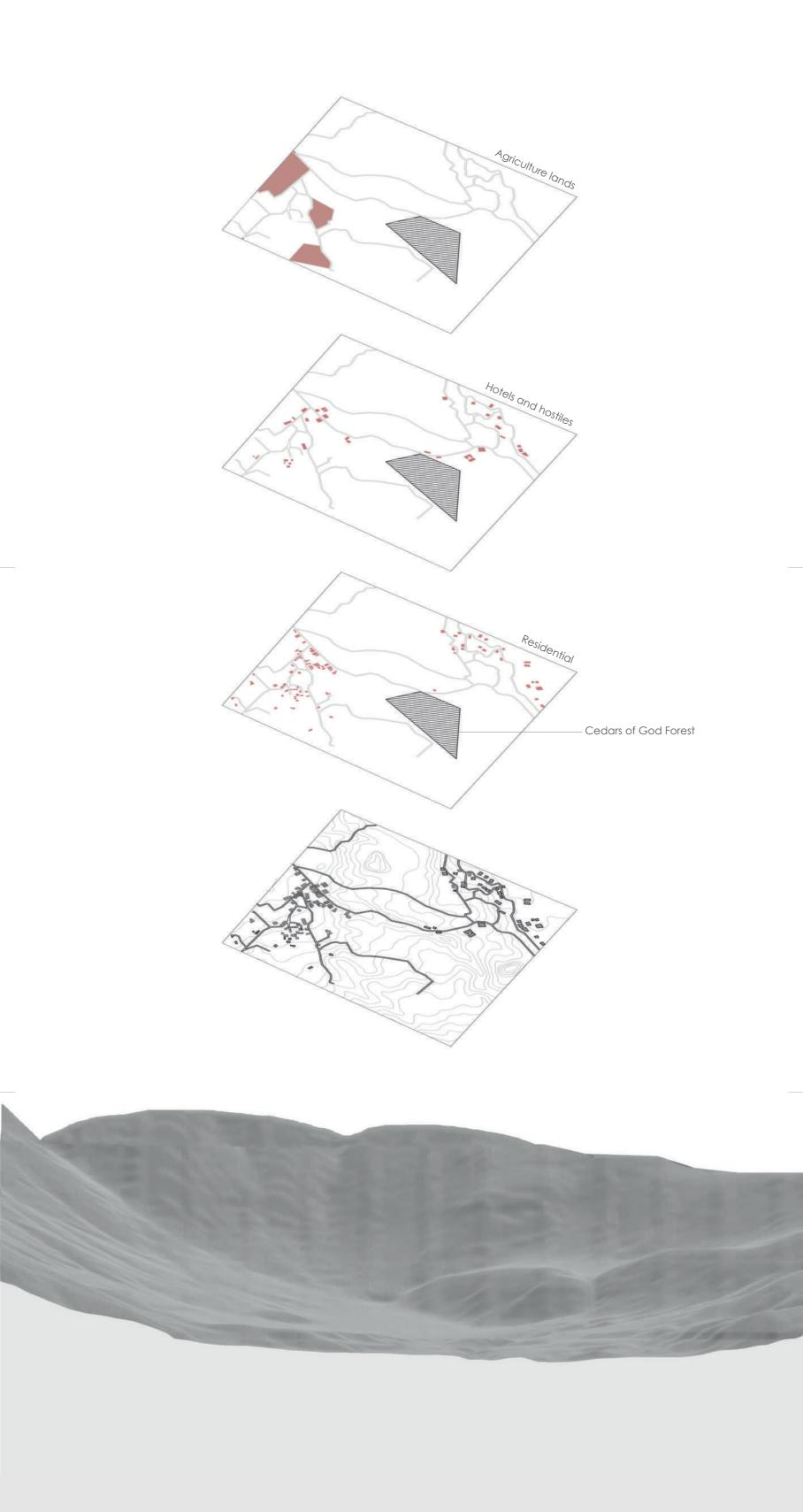




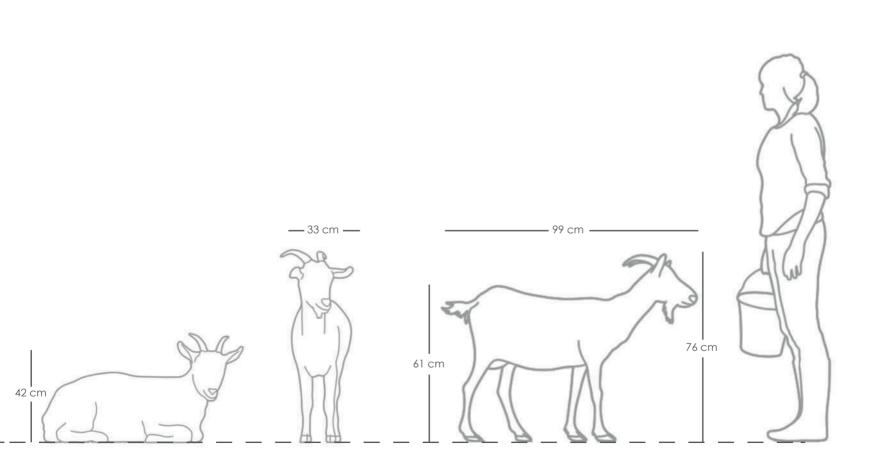


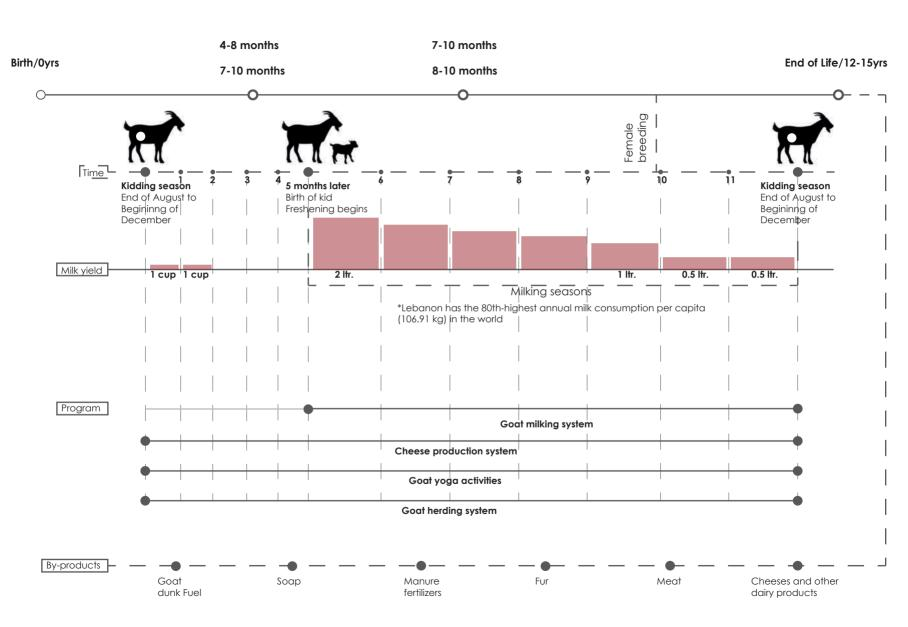
Bcharre: Town Center Section BB



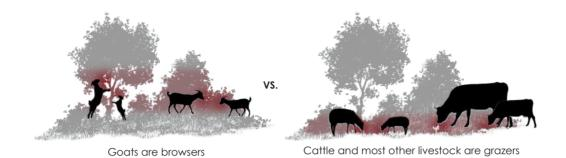


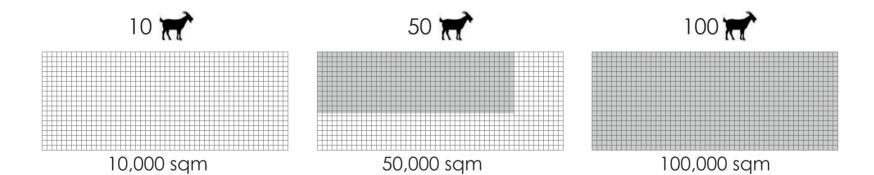
Arez: Touristic Center Section DD







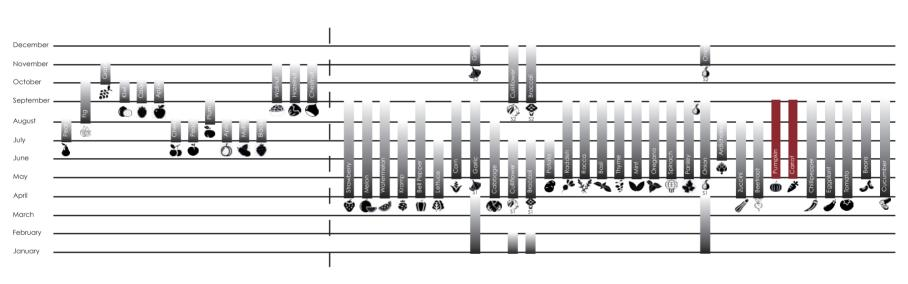




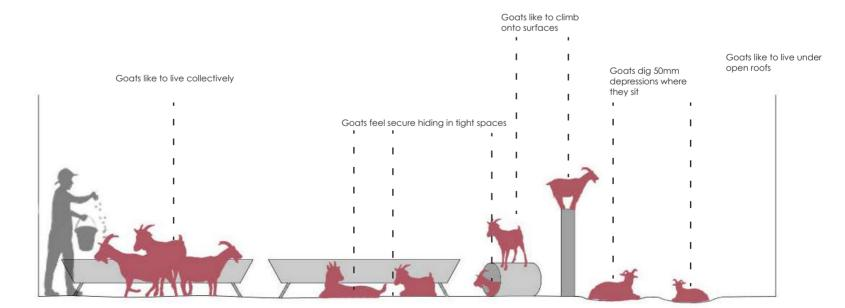
Pasture area

800-1200 sqm. /goat

A general rule of thumb is that ten goats will clear an acre in about one month.







Bcharre the dwelling of my heart -Gibran Khalil Gibran

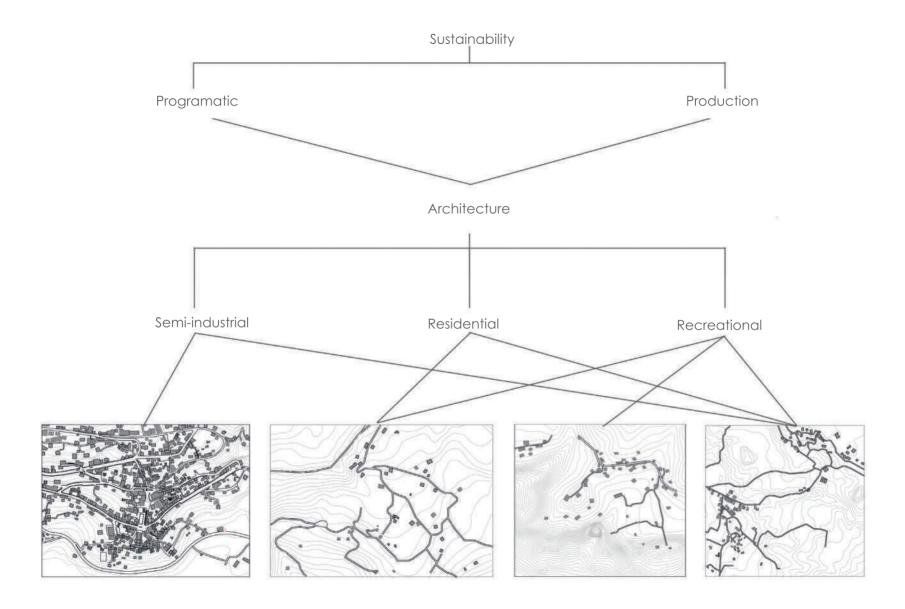
Part three

The sustainability of this project happens through the interrelation between the programmatic and production systems of the site. Those systems will take place through types of farm architecture that will be situated across designated site locations and provide the functional and

The architecture of the decentralized farm will be one that gradually

ranges across semi-industrial, recreational, and residential spaces that happen within the ecological context of their sites.

programmatic spaces required.



own extent, experience Bcharre from within functional and non functional spaces that celebrate Bcharre by bringing the spirit of the place into my architectural spaces.

As a stepping stone into the second phase of my project, I will be treating my 4 sites not as individual points but rather as connecters that run across the district of Bcharre. My intention will be to allow the user, to her or his

Vision




The Farm: Back to Nature Maria Khatib



#### Table of contents

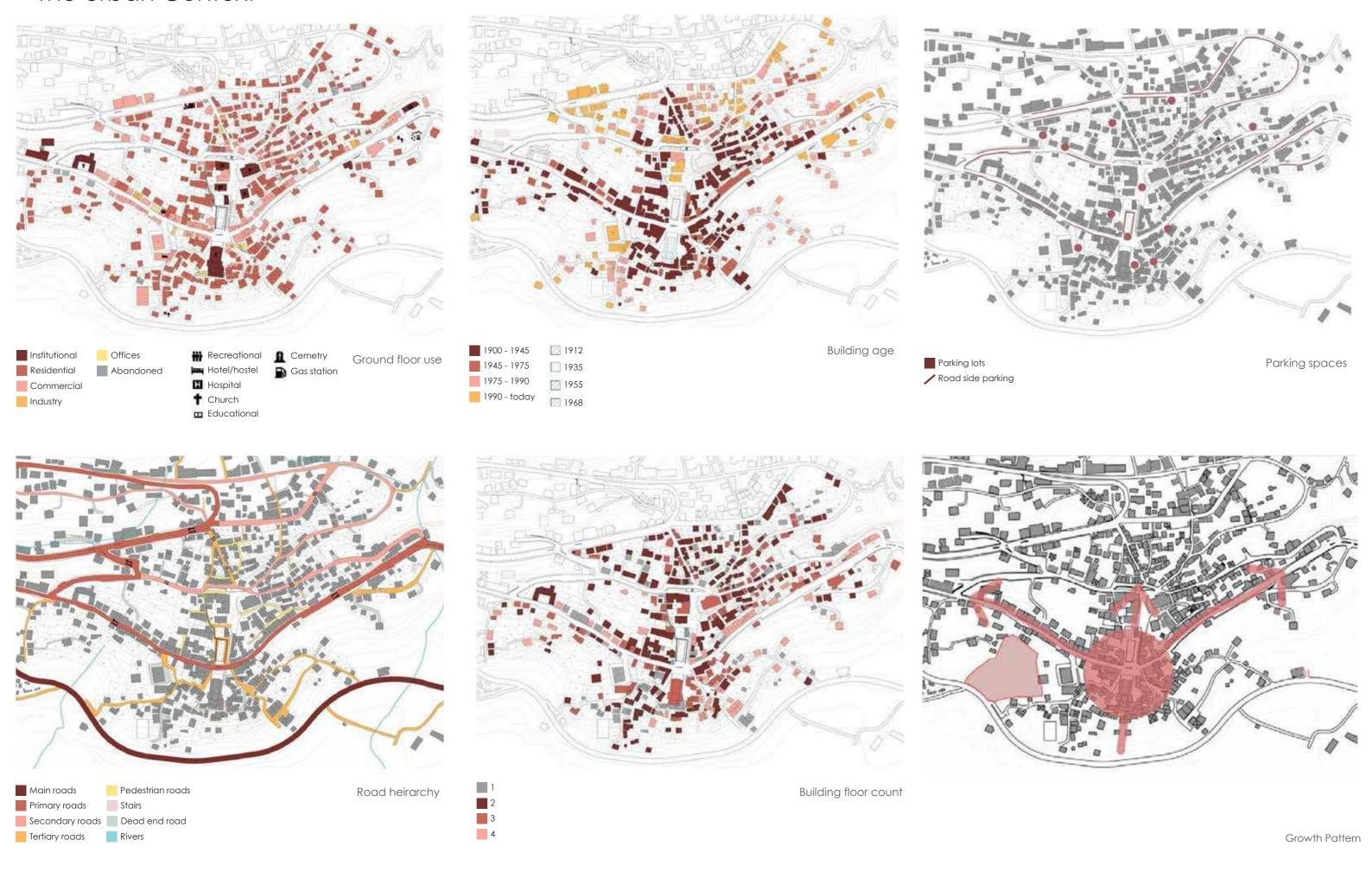
- 1. Thesis 1 kickoff
- 2. The urban context
- 3. Program and zoning
- 4. Bcharre: typological and morphological inspiration
- 5. Circulation and user cycle
- 6. Sustainable strategies
- 7. Materiality
- 7. Landscape treatment: vegetation zones

Thesis 1 kickoff



My thesis is about finding the way to build sustainably in a rural region while celebrating the simplicity of the rural lifestyle. My project is a decentralized rural farm that benefits from eco-tourism in order to help improve the socio-economic lives of local farmers and villagers.

#### The Urban Context





# The Urban Context The urban connector





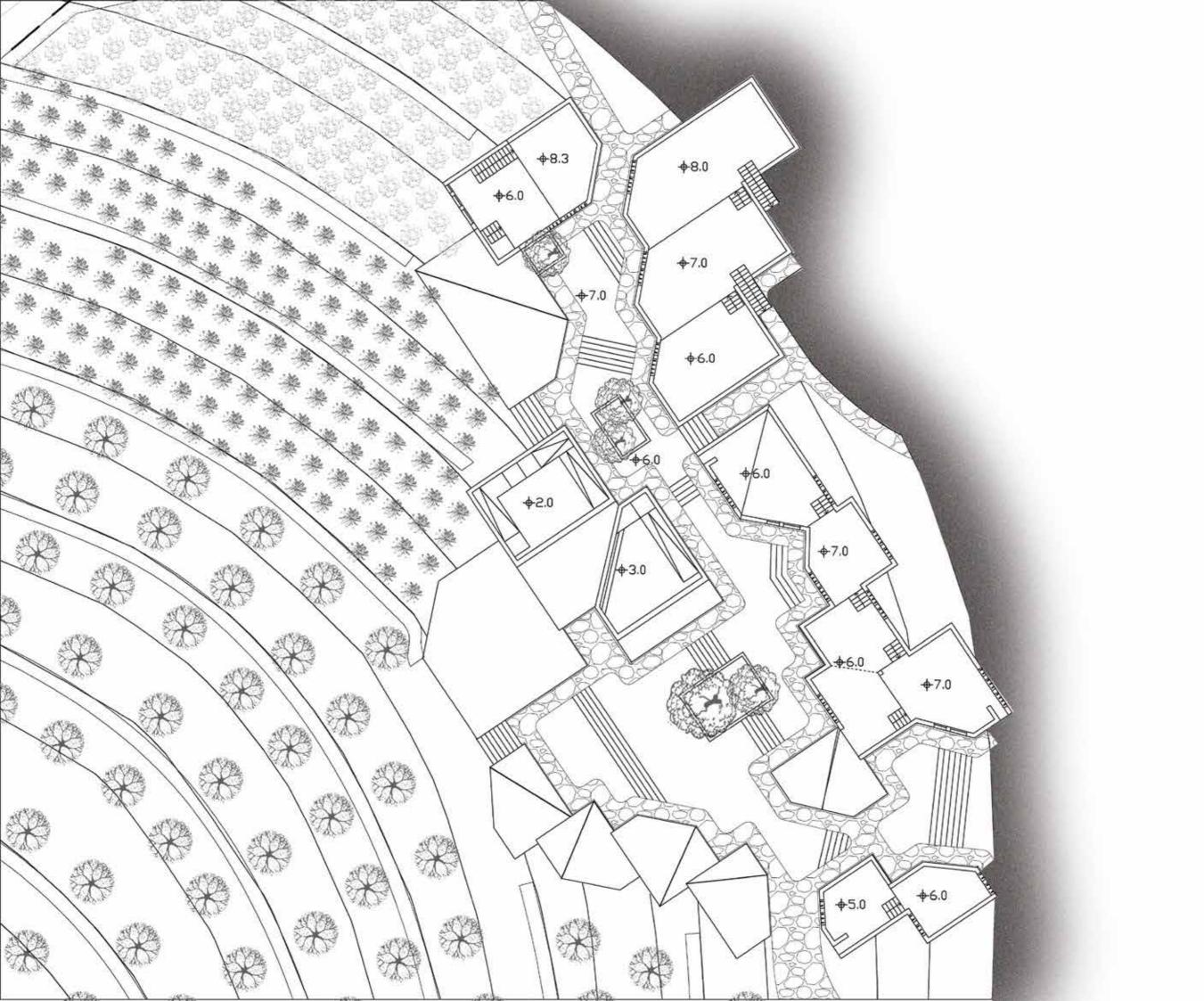


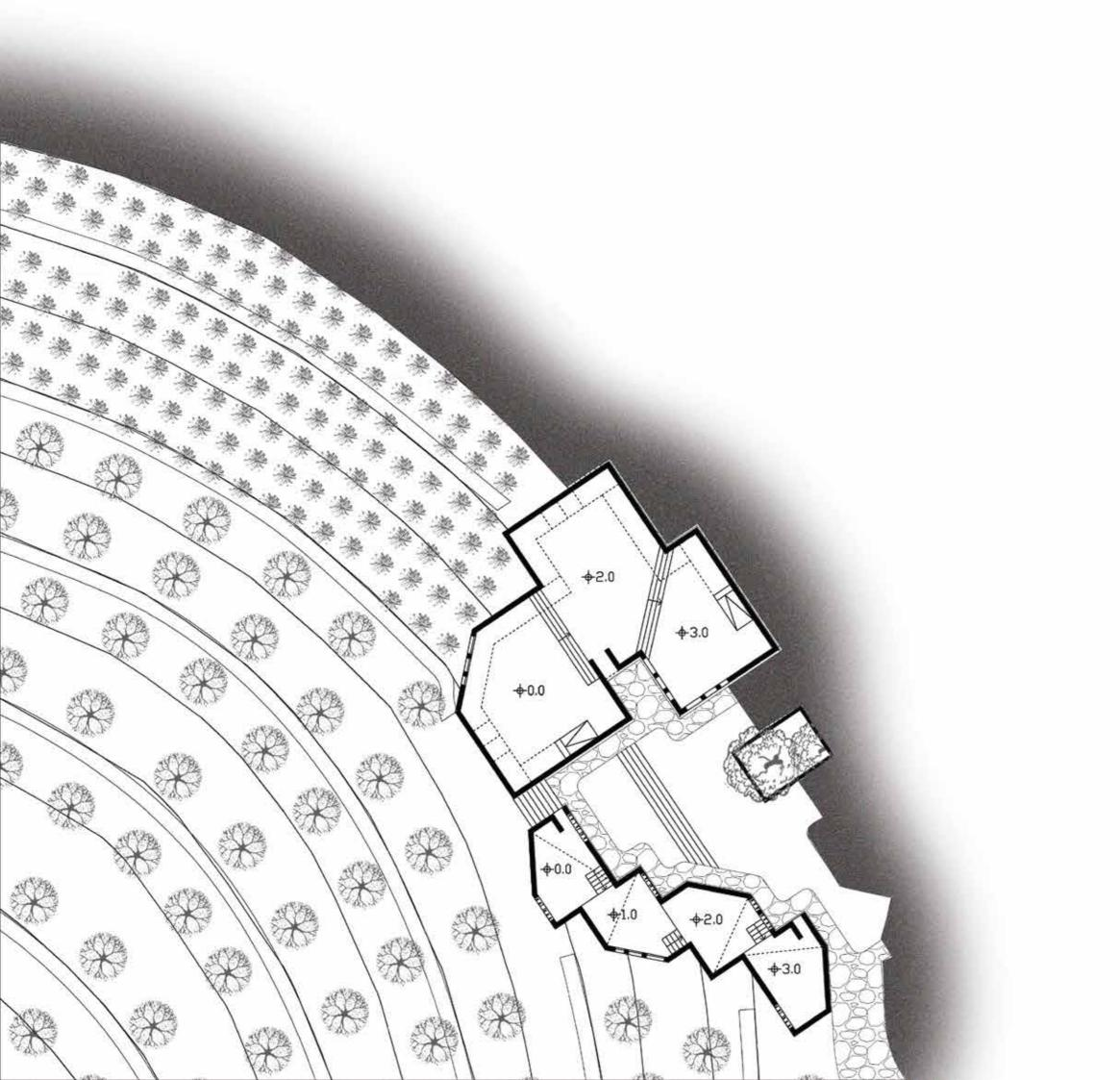












#### Program and Zoning



Office zone

Entrance / reception

Offices

Conference room

Produce shop

Check point

Packaging

Production zone

(Shankleesh and apple jam)

Processing room

Drying room

Ripening room

Refrigiration room

(Goat food and goat milk soap)

Processing room

Drying room

Saponification room

Agriculture work zone

Goat milk storage

Apple storage

Corn and carrot storage

Harvest sorting room

Firewood storage

Multi-use public zone

Seminar space

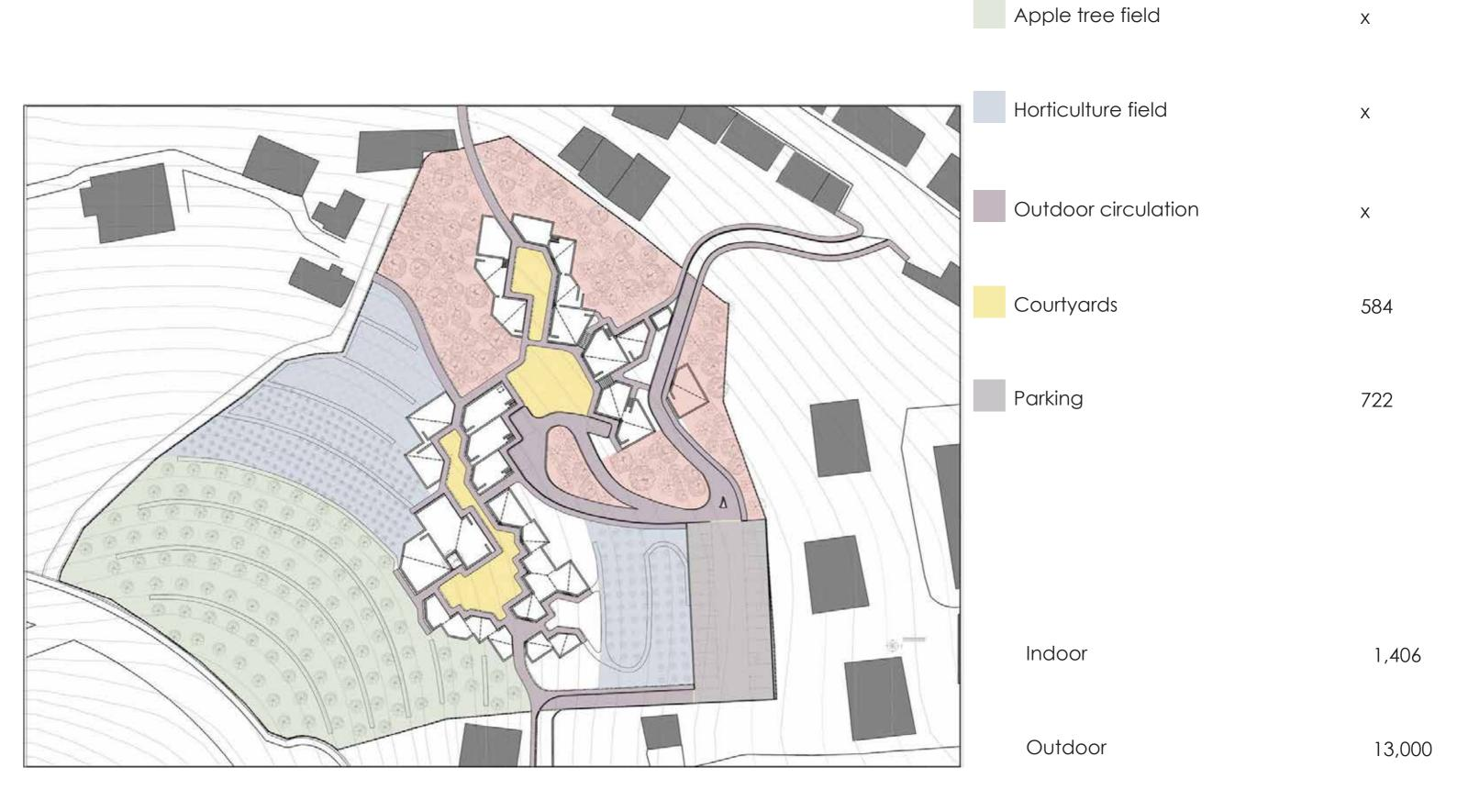
Goat shelter

Multi-use rooms (x12)

# Program and Zoning




Office zone		265	
1	Entrance / reception	200	57
2	Offices		50
3	Conference room		41
4	Produce shop		36
5	Check point		12
6	Packaging		69
Production zone		308	
(Shankleesh and apple jam)			
7	Processing room		59
8	Drying room		32
9	Refrigiration room		34
10	Ripening room		39
(Goat food and goat milk soap)			
11	Processing room		49
12	Saponification room		45
13	Drying room		50
Agriculture work zone		289	
14	Apple storage		67
15	Corn and carrot storage		59
16	Goat milk storage		47
17	Harvest sorting room		64
18	Firewood storage		52
Multi-use public zone		545	
19	Seminar space		12
20	Goat shelter		91
21	Multi-use rooms (x12)		32



Building law allows for 20% (2,600)

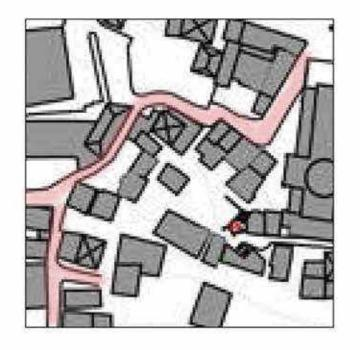
Wild trees

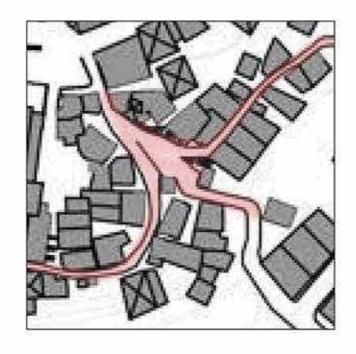
Χ

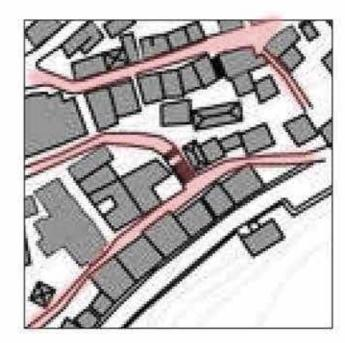


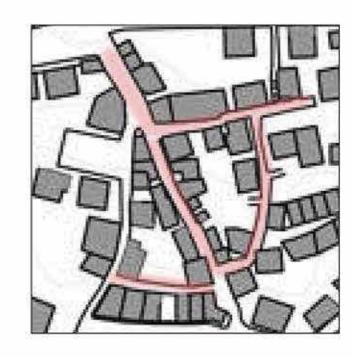
Bcharre: Typological and Morphological Inspiration

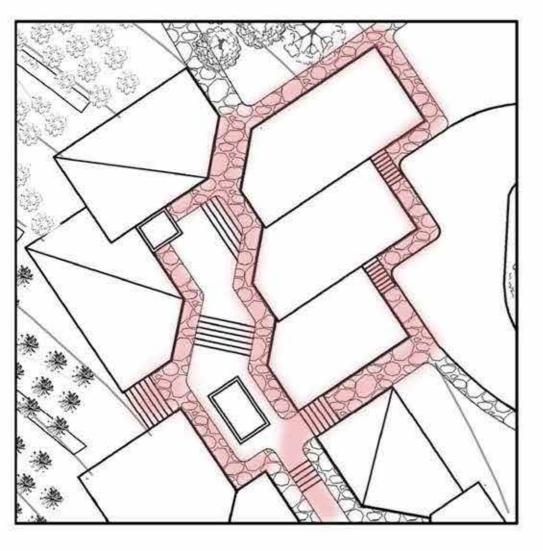
2. Narrow pathways (زواریب)

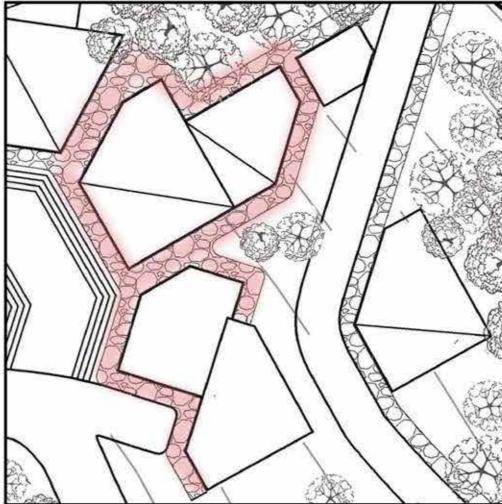


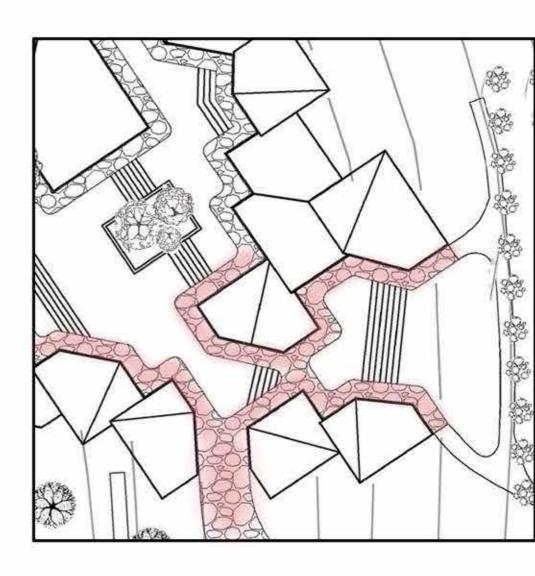






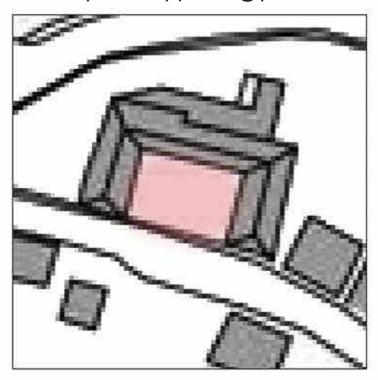


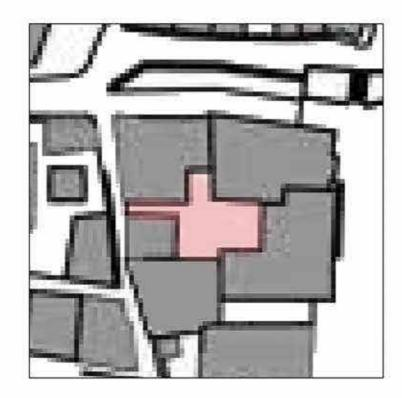


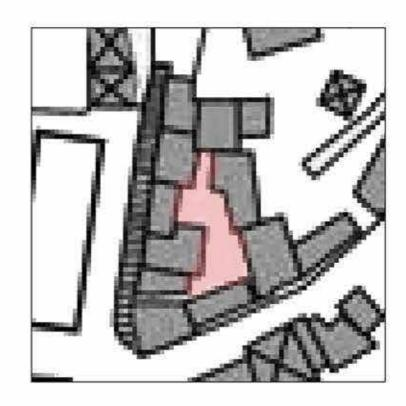


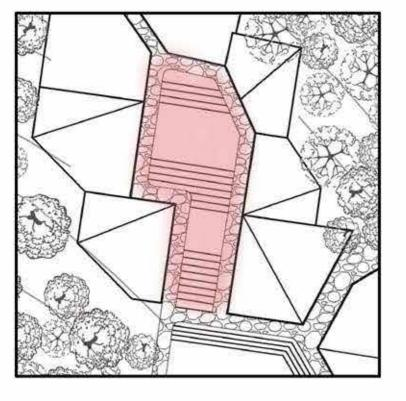
# Bcharre: Typological and Morphological Inspiration

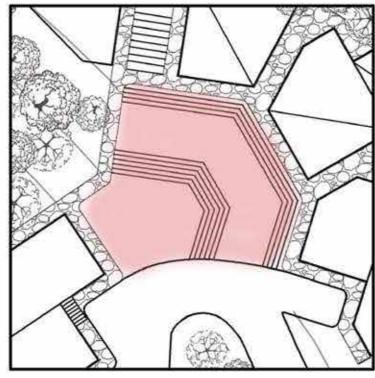
# 3. Courtyard typology

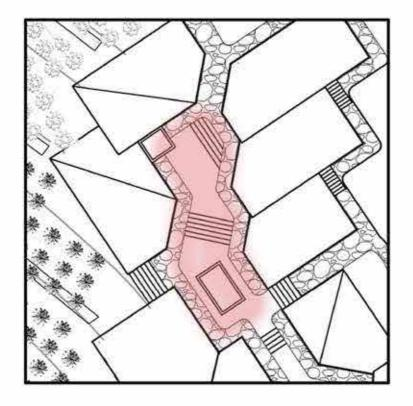


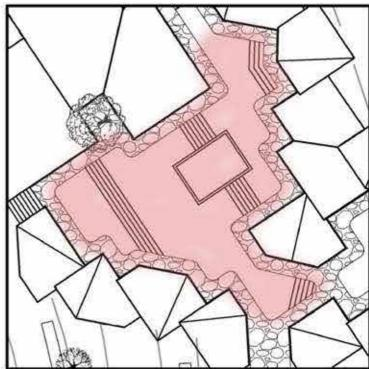










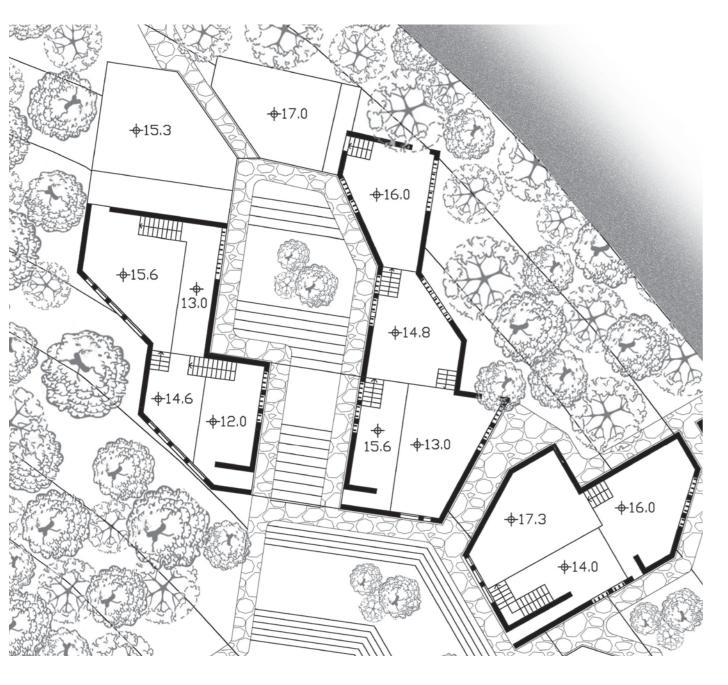


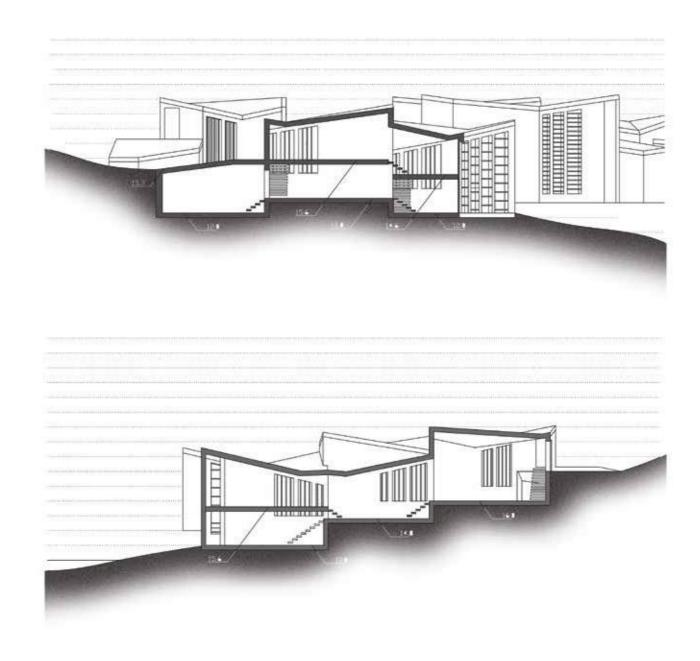


Arriving through the **porous entry points**, the emplyed villagers spend most of their time at the production zone. **During the summer**, they are producing traditional Shankleesh and soap, both made of goat milk. **During the winter**, they are producing goat food made of carrots and pumpkins produced on site, and apply jam, made of apples **produced on site**.

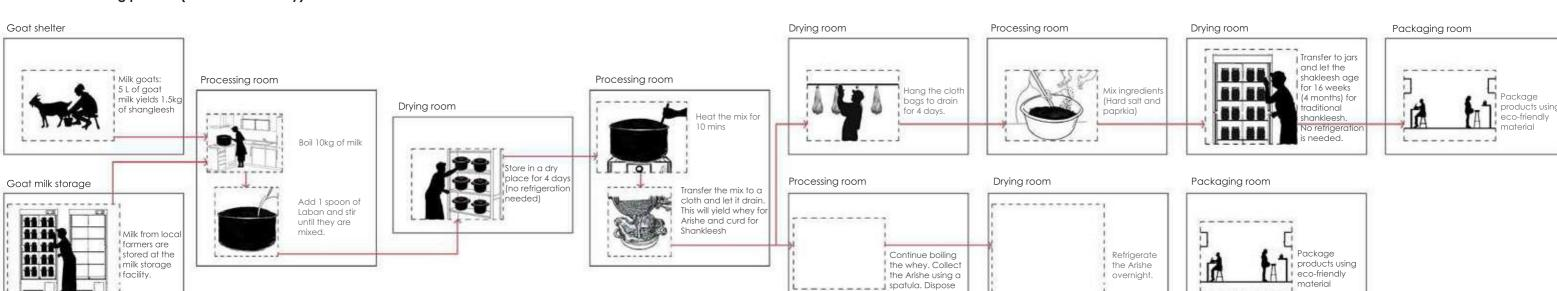
Managment employees work nearby the production zone for **close communication**.

A common courtyard space is adjacent to all.





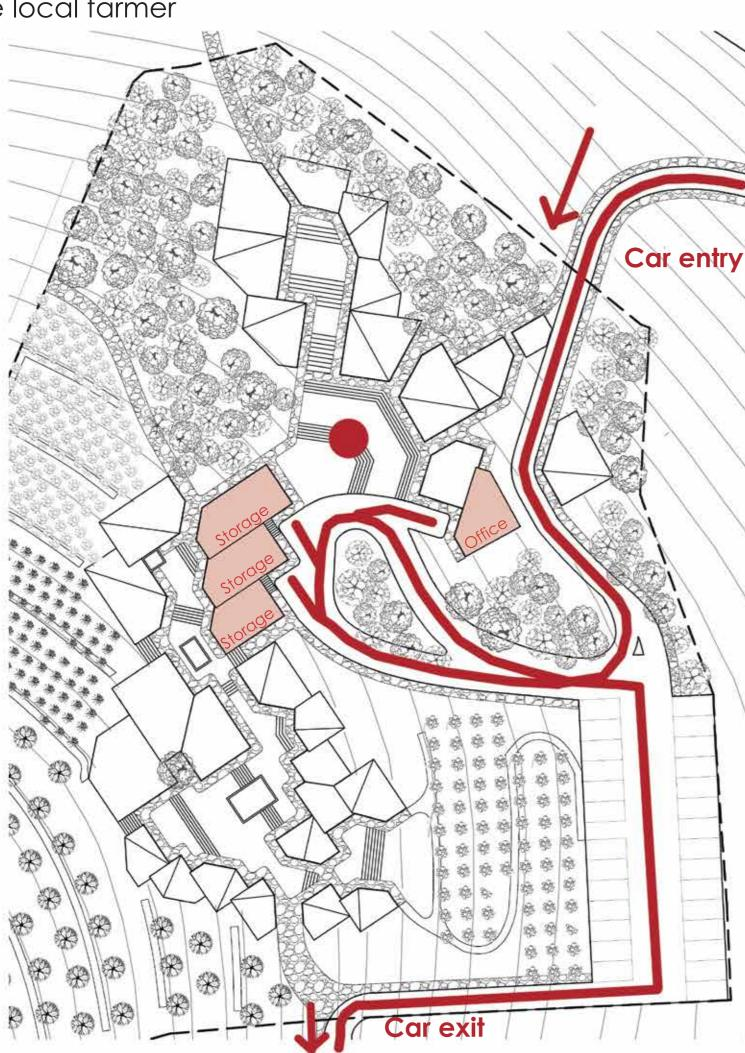
#### Shankleesh making process (the traditional way)



the liquid content



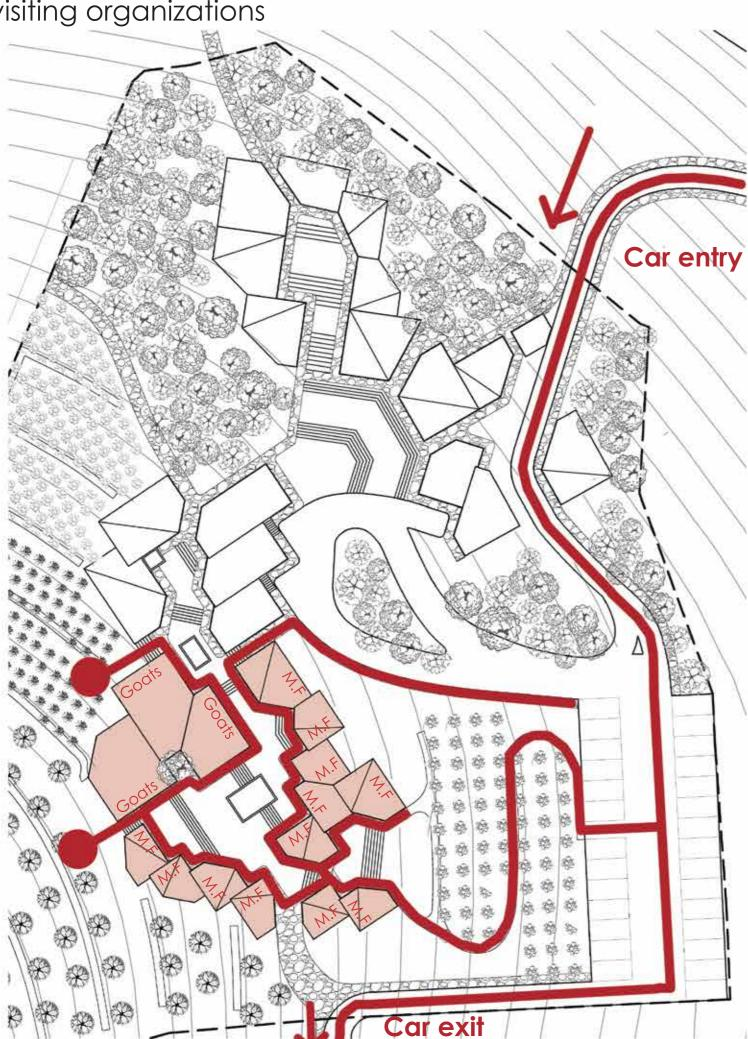
# Circulation and User Cycle The local farmer



Local farmers arrive in their trucks to the Farm. They take a **designated road** to arrive first at the packaging facilities where they **park their trucks** and drop off their products. They then proceed to the offices where they are paid for their goods. A nearby **courtyard** is a place to mingle with the employees.

They then continue their road and exit through the lower end of the project to the **Ehden highway**.

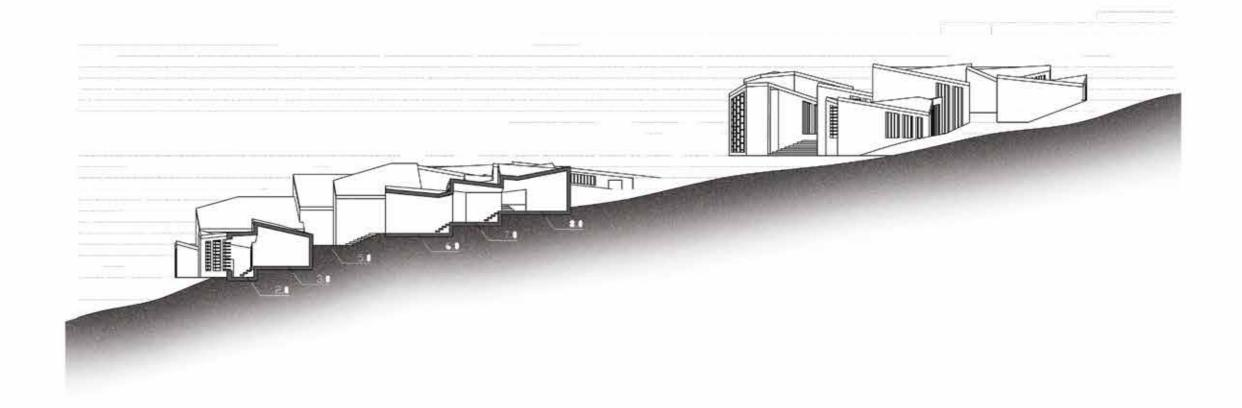
Circulation and User Cycle
The visiting organizations

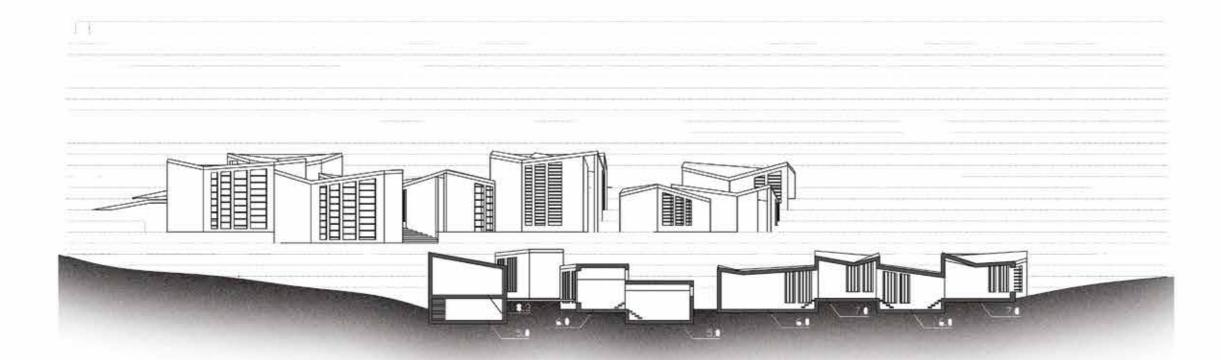


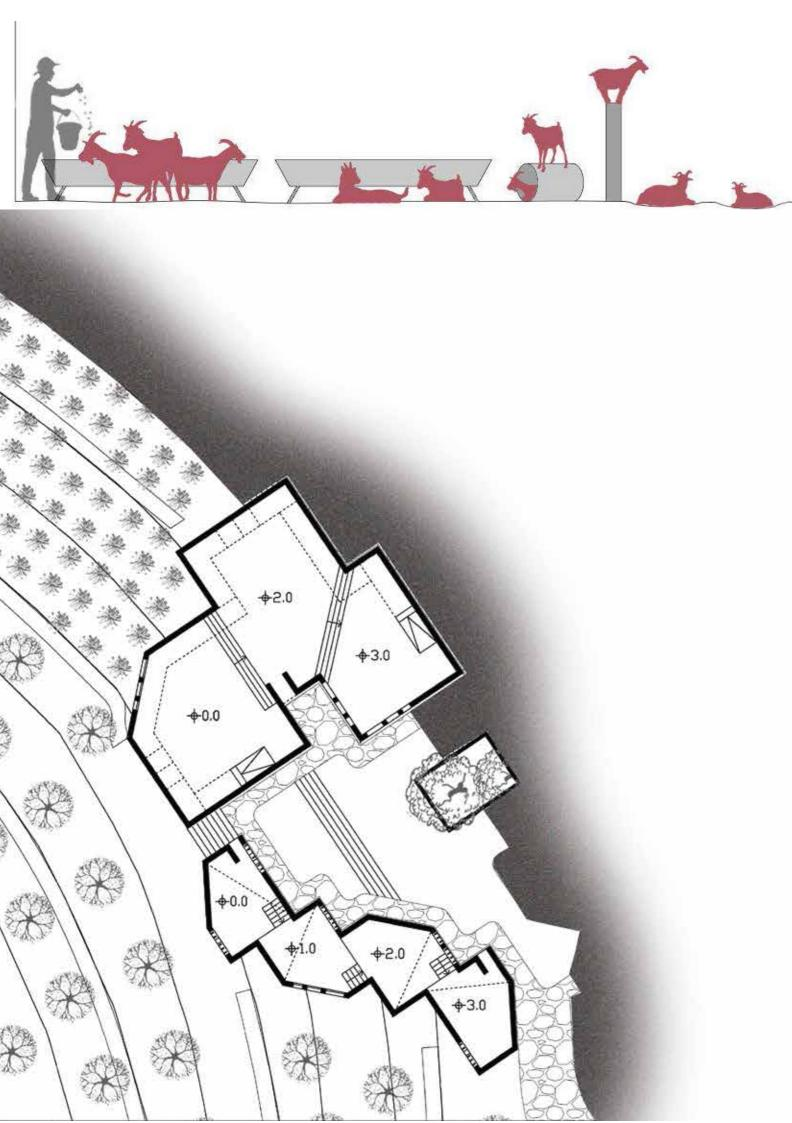
Visiting organizations, such as Maronite Scouts of Bcharre, Municipality of Bcharre, and The Local Gibran Art Fairs host workshops and seminars at the multifunctional spaces. They park their cars and walk through the pumpkin fields to the courtyard.

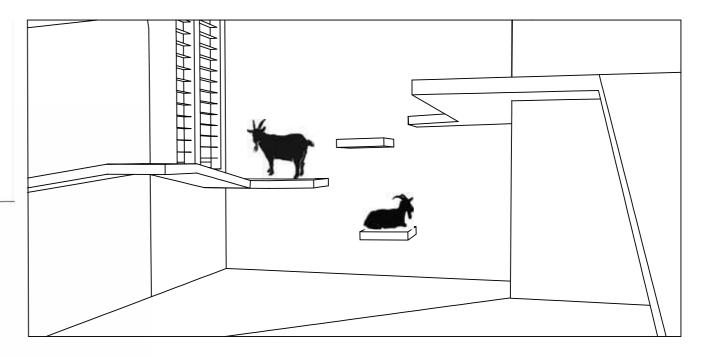
The multi-use facility has **direct access to the agriculture fields** to be used for agriculture seminars.

The goat shed is open to the public courtyard for a space where **goats can be released inside** the courtyard.




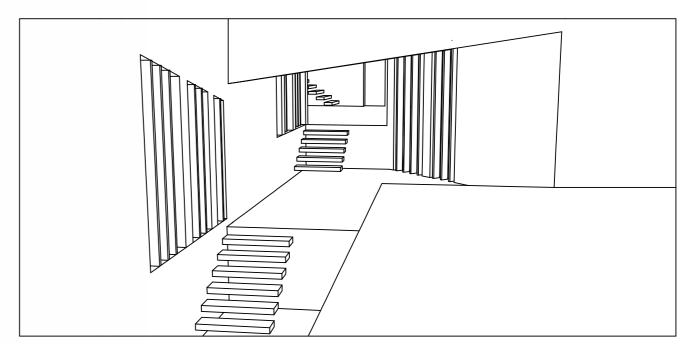




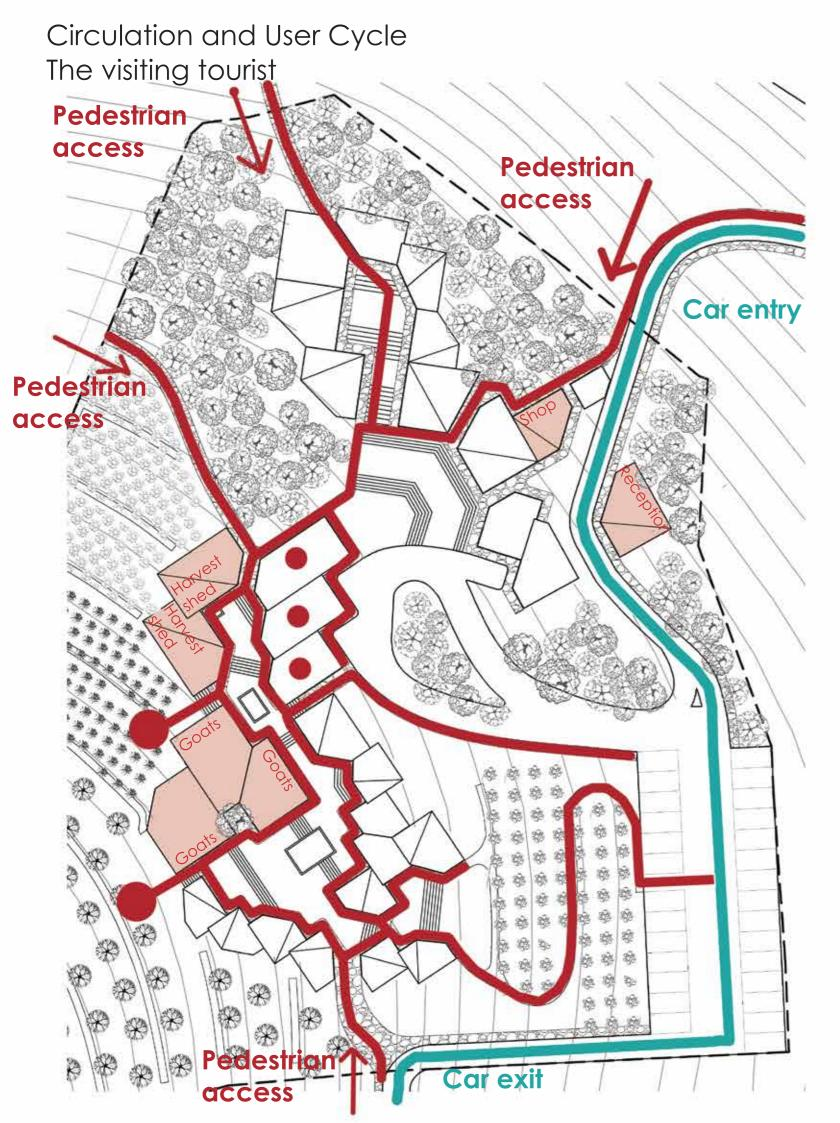


Goat shed interior





Multifunctional space interior



Tourists visiting Bcharre can enter the project through several pedestrian access points that lead directly to the village main road.

Visitors can spend time **harvesting crops** at the agriculture fileds and **learning how to milk goats** at the goat shed.

#### Tourism

Information according to 2019 records

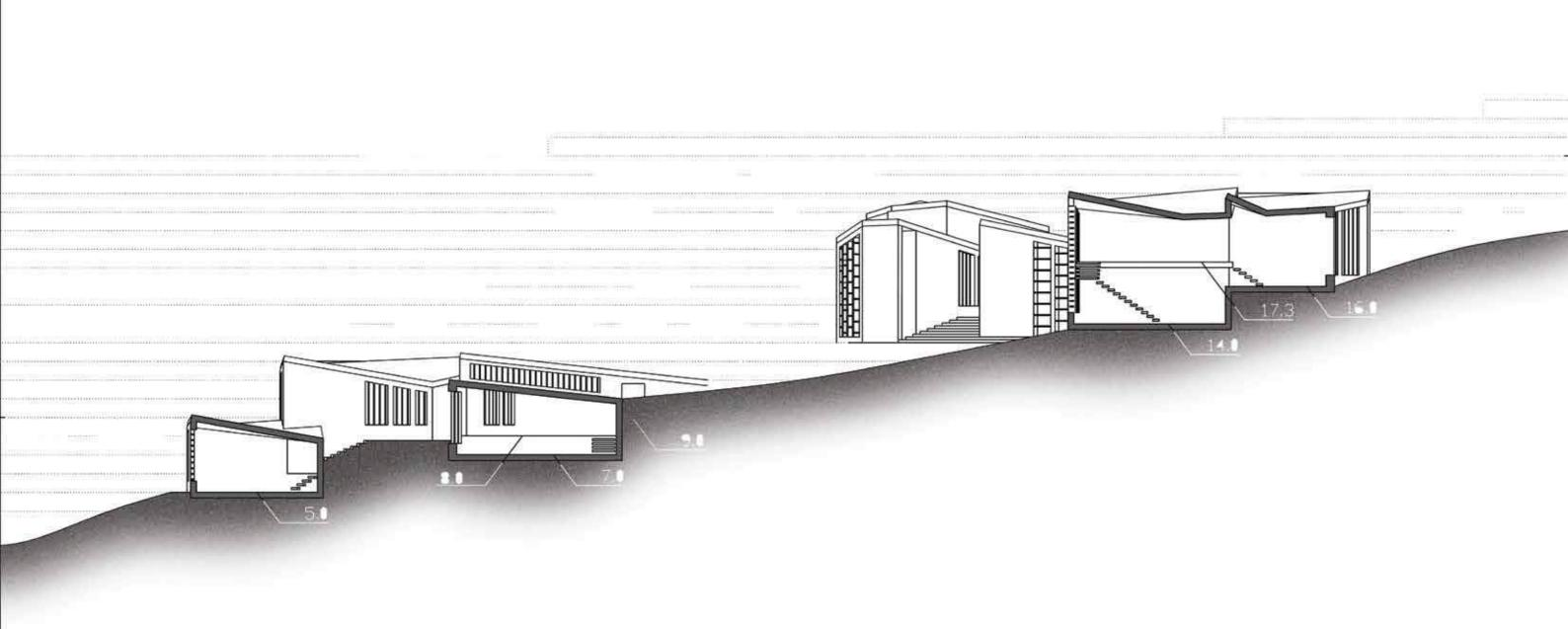
500,000 tourists / year in Bcharre district


250,000 to the town of Bcharre, Cedars Forest, and Kadisha Valley

Forest of God	80,000
Gibran Khalil Gibran Museum	40,000
Mountain top (jered)	15,000
Kadisha Grotto	20,000
Valley	160,000

\$

6-10 million / year





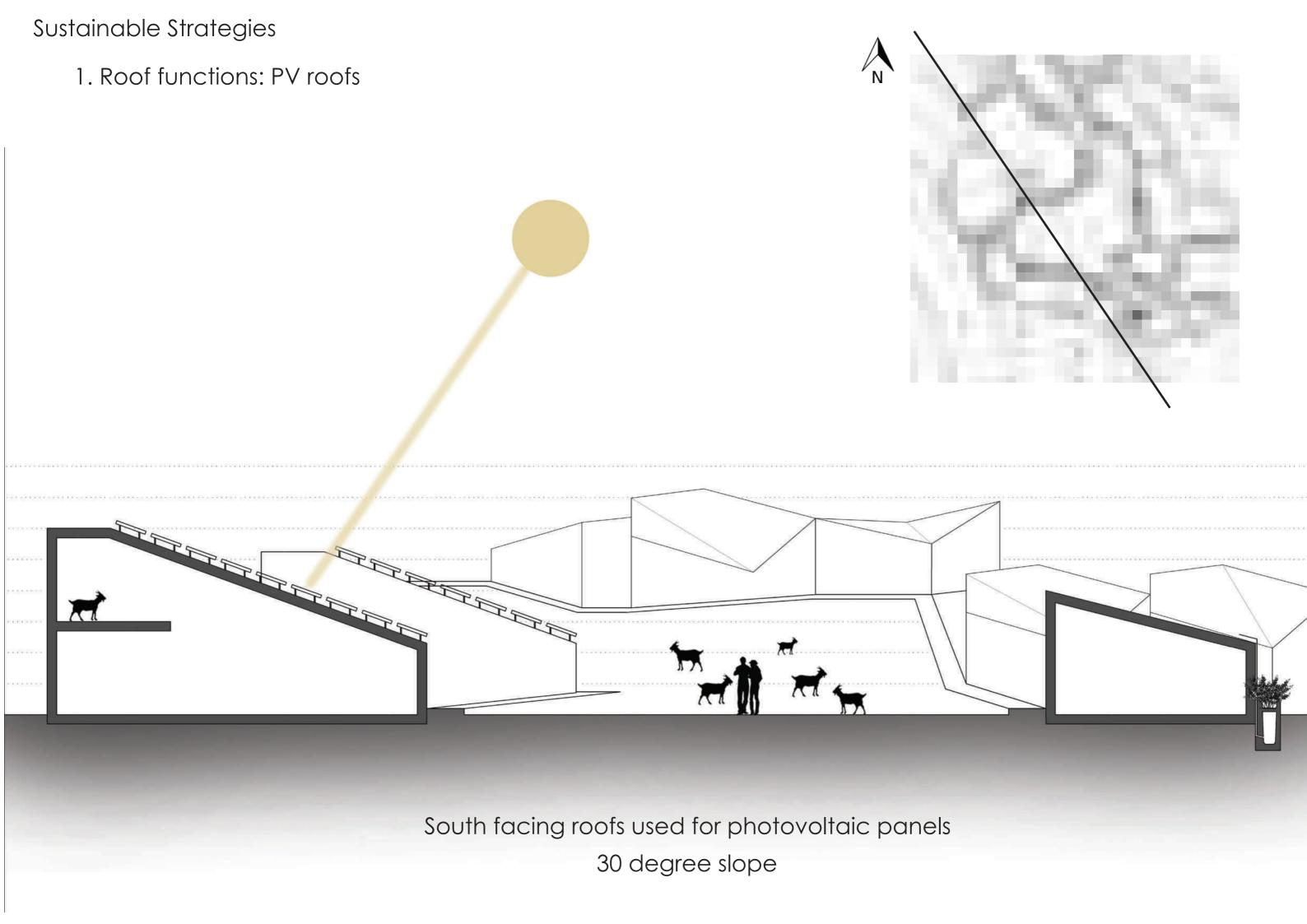
#### Roof functions



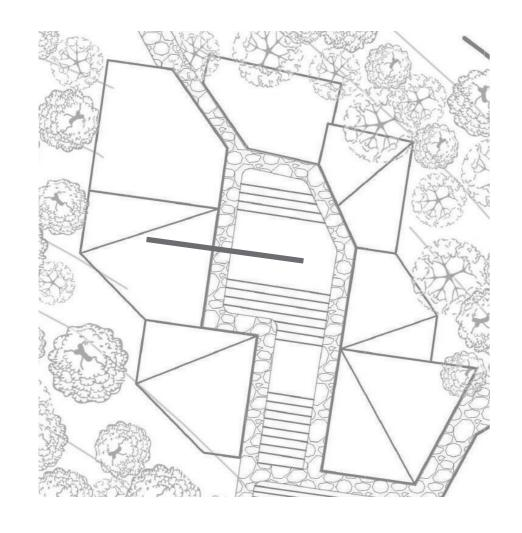
PV roofs

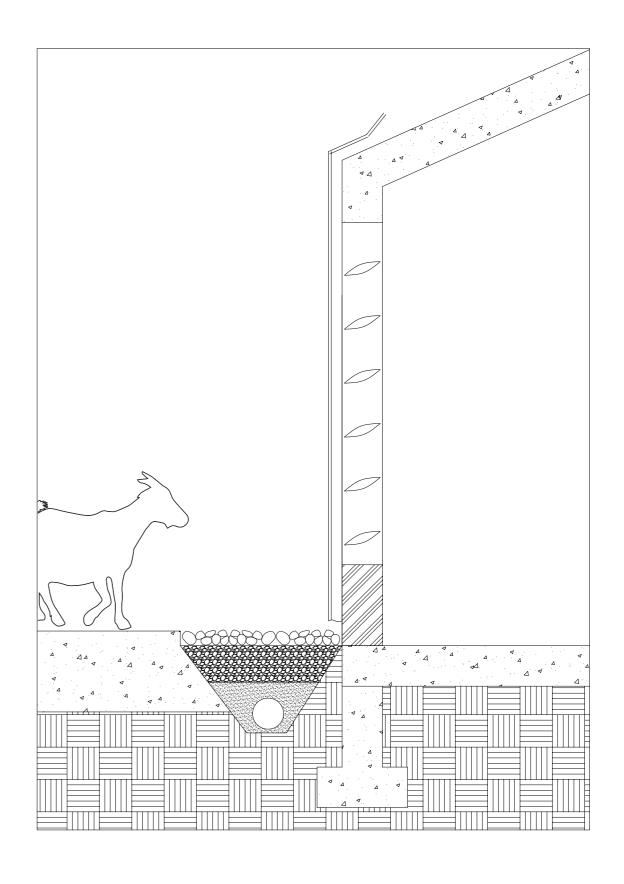


Accessible roofs (geothermal heating of storage facilities)



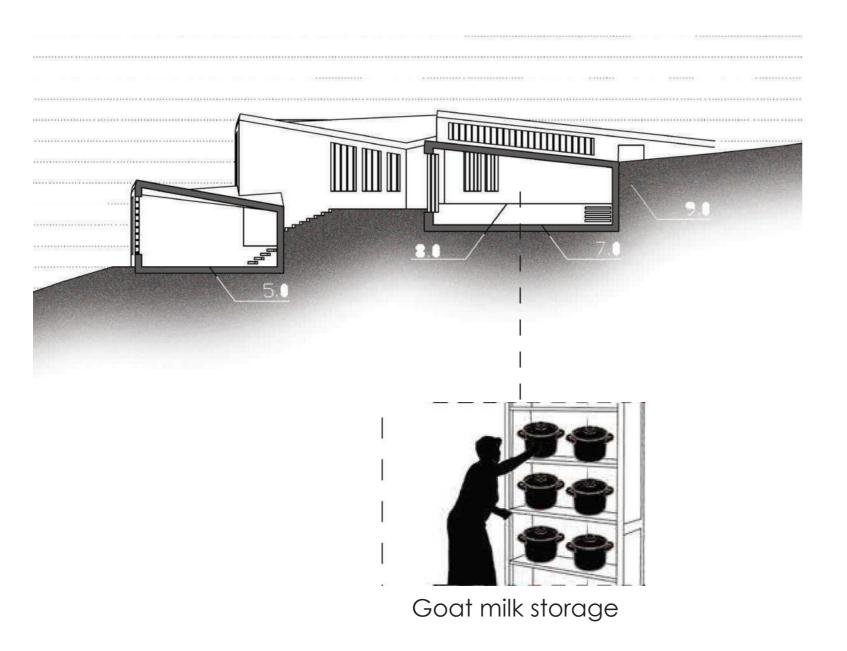
#### 2. Roof functions: Rainwater collection

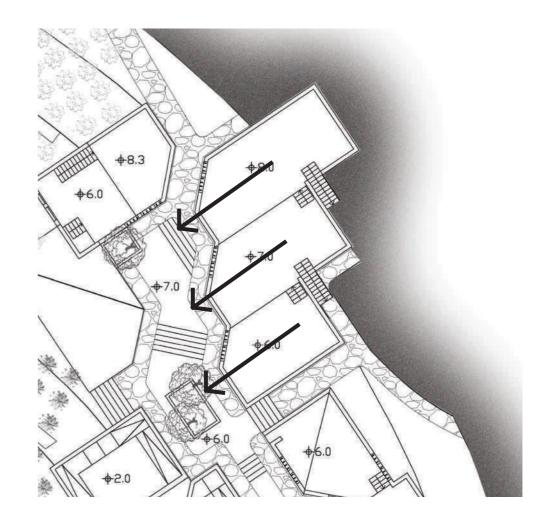




Sloped roofs used for rainwater collection are gathered by the gutter, through gravel pathway, and to rainwater reservoirs located under the concrete courtyards.


3. Roof functions: Accessible roofs
Geothermal heating



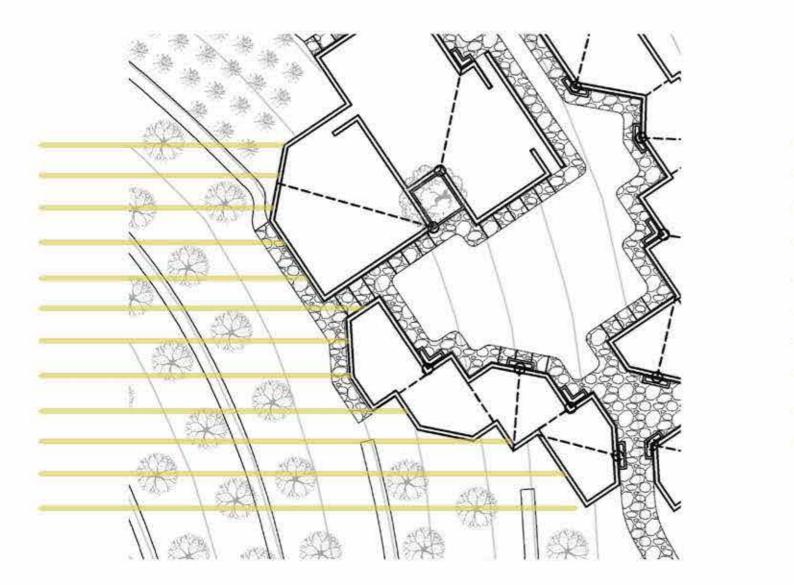


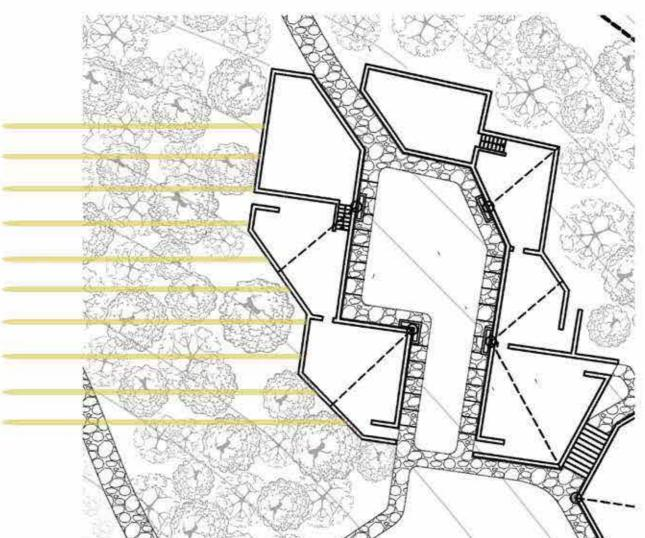
View to kadisha valley

Storage facilities benefit from geothermal heating while allowing accessible roofs.



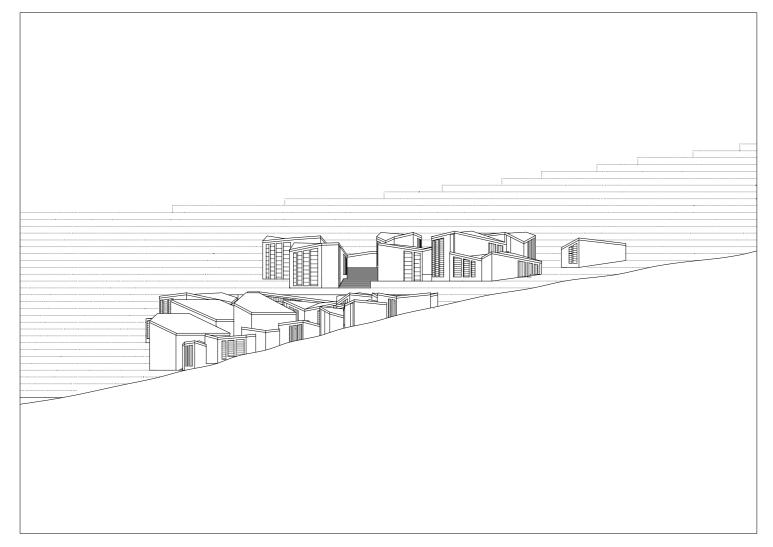
### 4. Massing and orientation

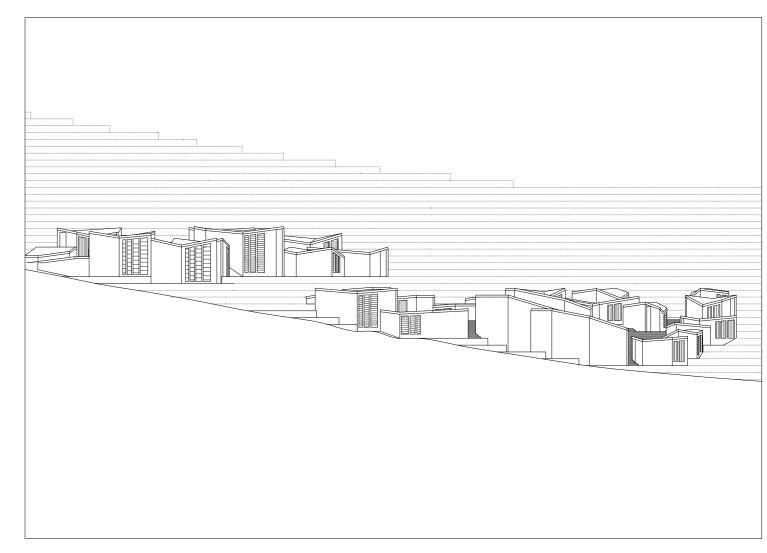




Masses tilt away from the West to protect from perpendicular western afternoon sun.

#### 5. Fenestration placement and louvres





South elevation

West elevation

Minimize East and west sun exposure while maximizing North and South sun exposure

Mazimize South facade windows for maximum daylight

Horizontal shading devices on the South façade. Vertical shading devices on East and West facades.

Open windows for wind flow from South West to North East

# 6. Compact typology



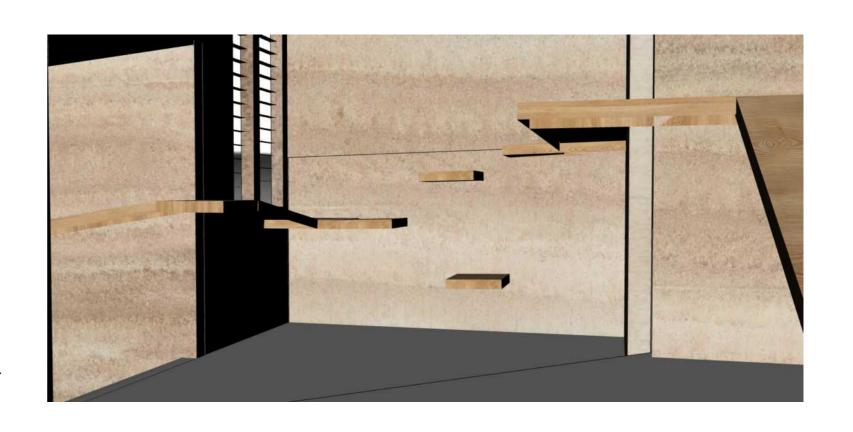
Compact buildings reduces heat loss in cold climate





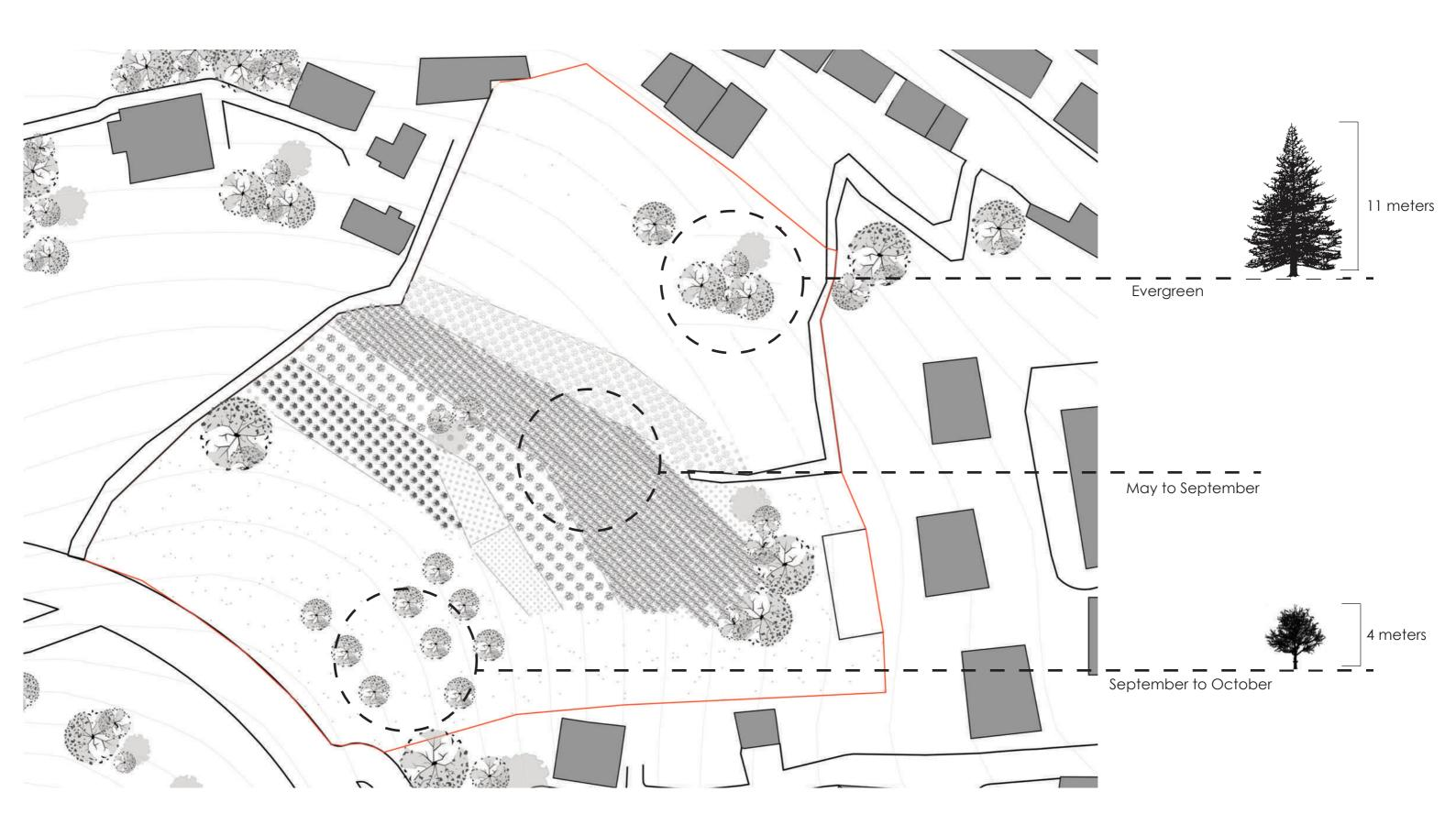


Goat house decking is made from recycled project construction formwork wood



### Landscape Treatment: Vegetation Zones

# Existing landscape scenario



### Landscape Treatment: Vegetation Zones

# Proposed vegetation distribution



#### Landscape Treatment: Vegetation Zones

### Proposed vegetation distribution



Accessible to goats

Building or road barrier

#### **BIBLIOGRAPHY**

http://www.fao.org/newsroom/common/ecg/1000445/en/lebanondnamfinalreporttcp.pdf

https://ngb.org/2017/04/11/why-and-how-to-create-a-healing-garden/

http://www.cdr.gov.lb/eng/progress\_reports/pr102016/Eagric.pdf

https://data2.unhcr.org/en/documents/download/64042

https://www.raconteur.net/sustainability/top-5-tech-innovations-in-agriculture

https://medium.com/sciforce/smart-farming-or-the-future-of-agriculture-359f0089df69